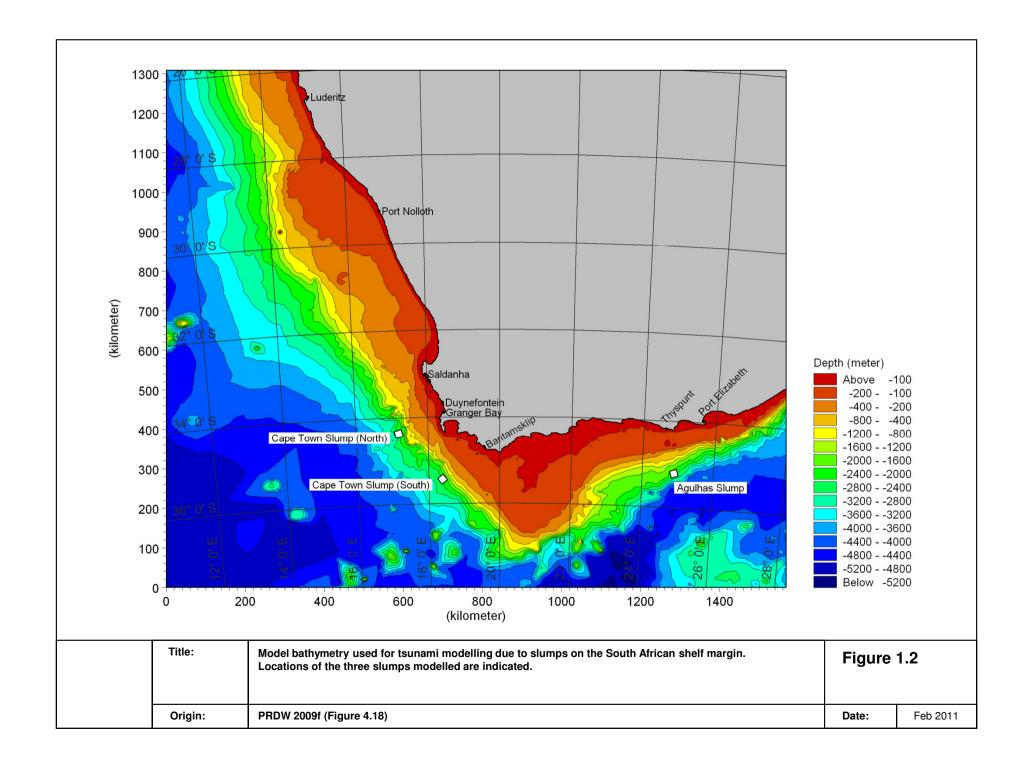
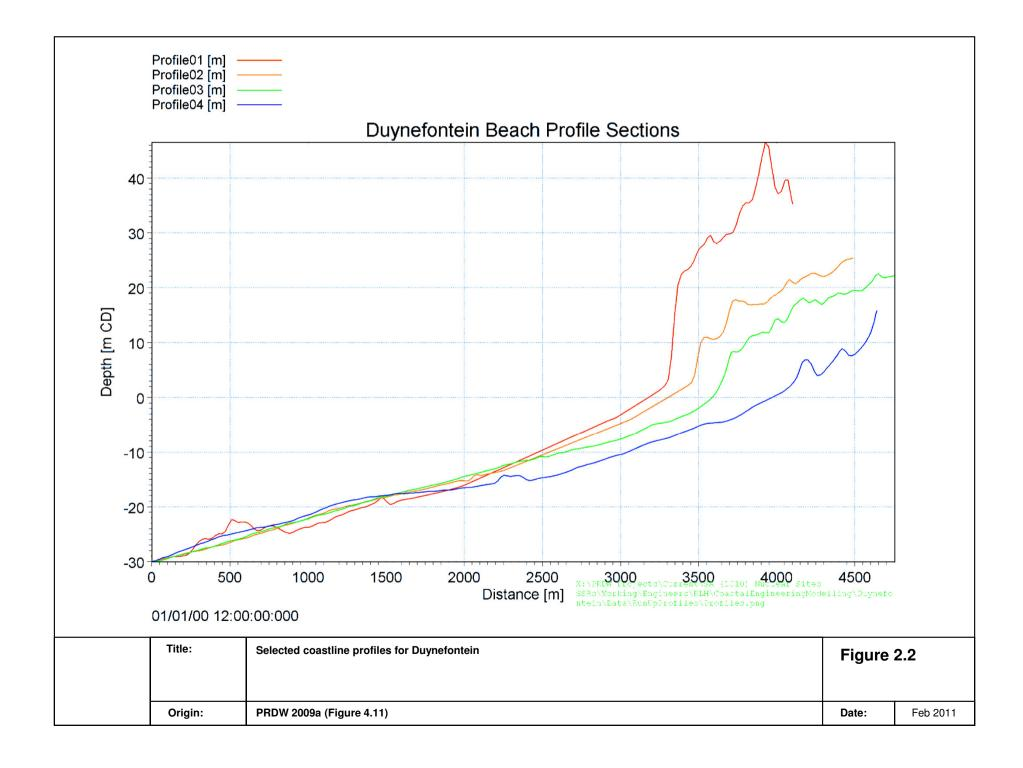
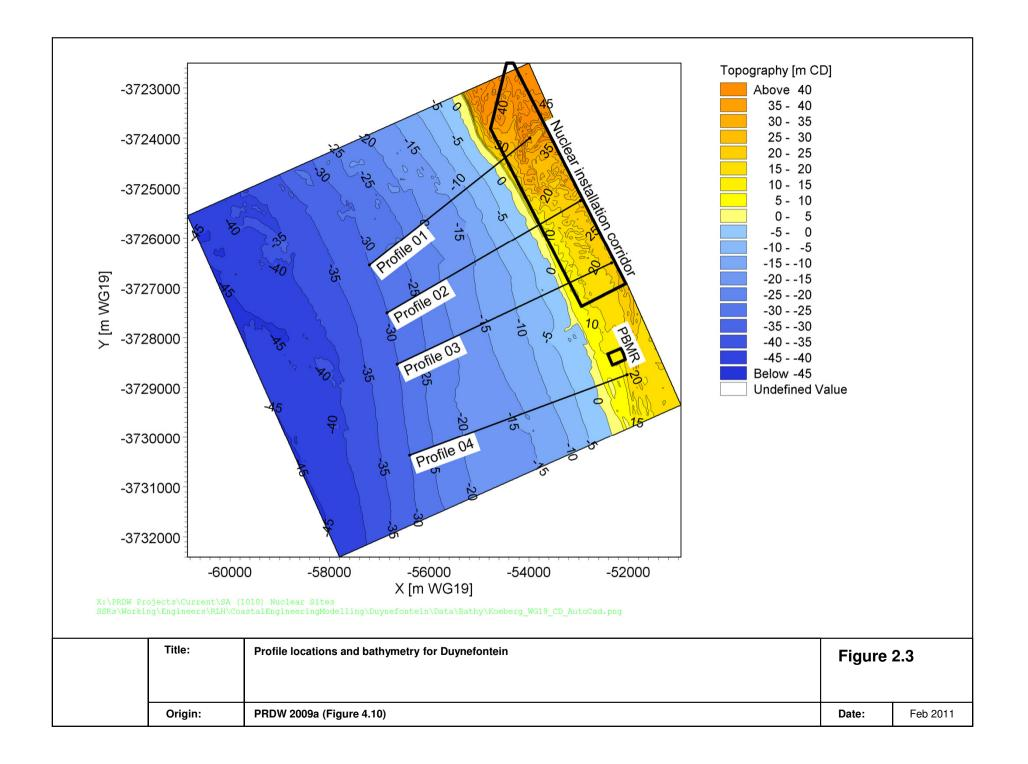
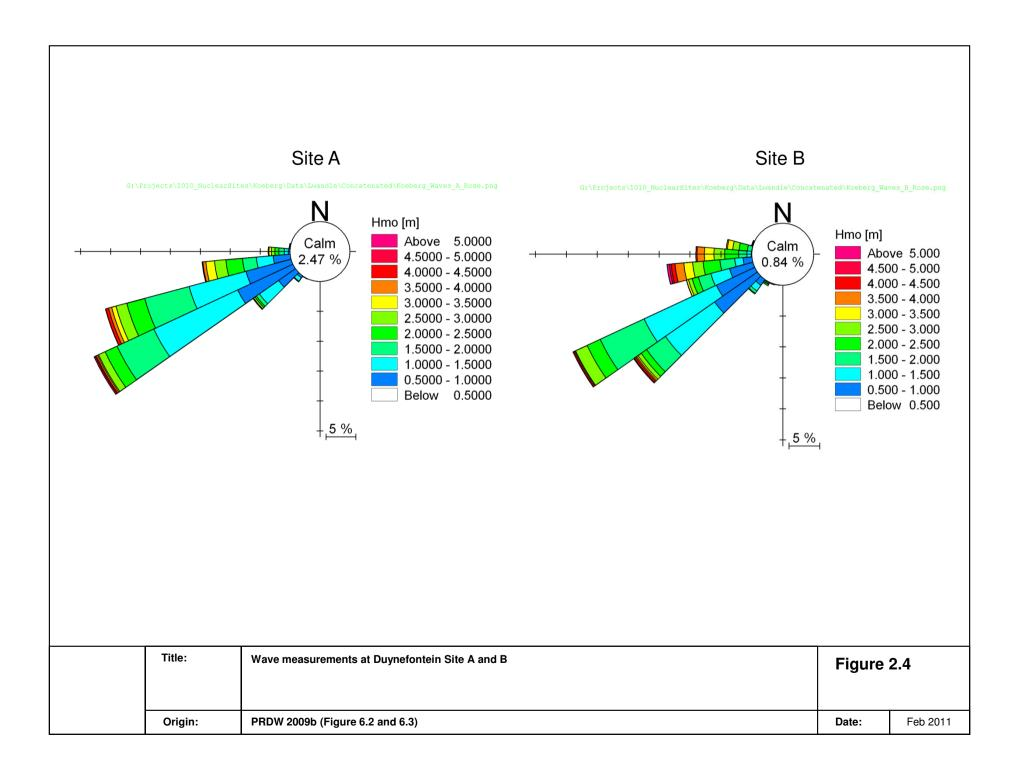


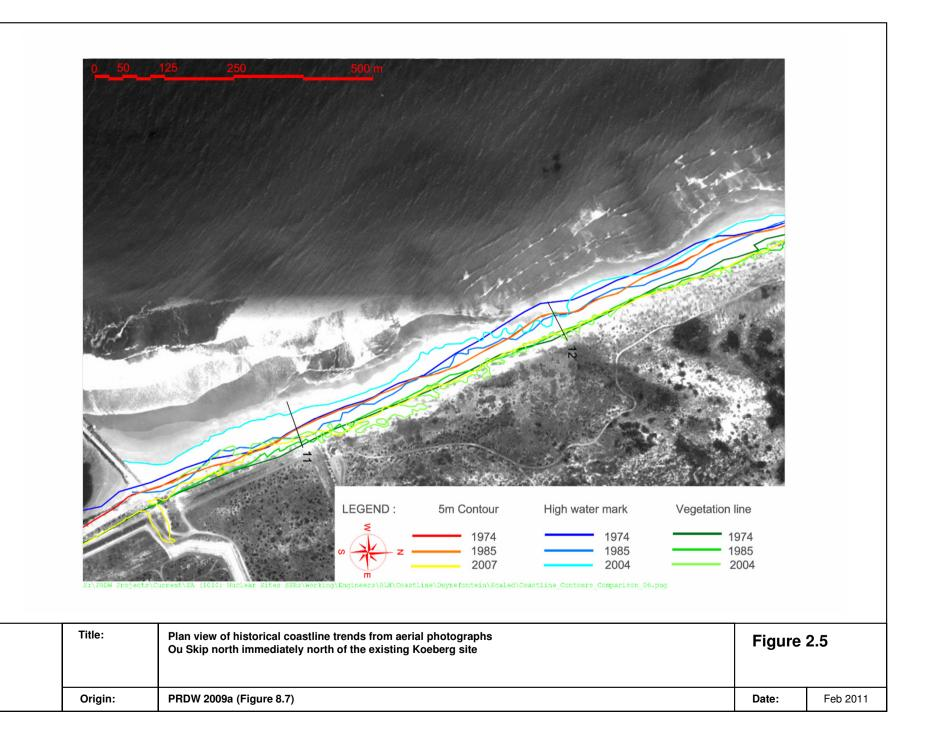
Title:	Locations the Nuclear Sites and SANHO tide gauges used for the Coastal Engineering Investigations		1.1
Origin:	PRDW 2009a (Figure 4.1)	Date:	Feb 2011

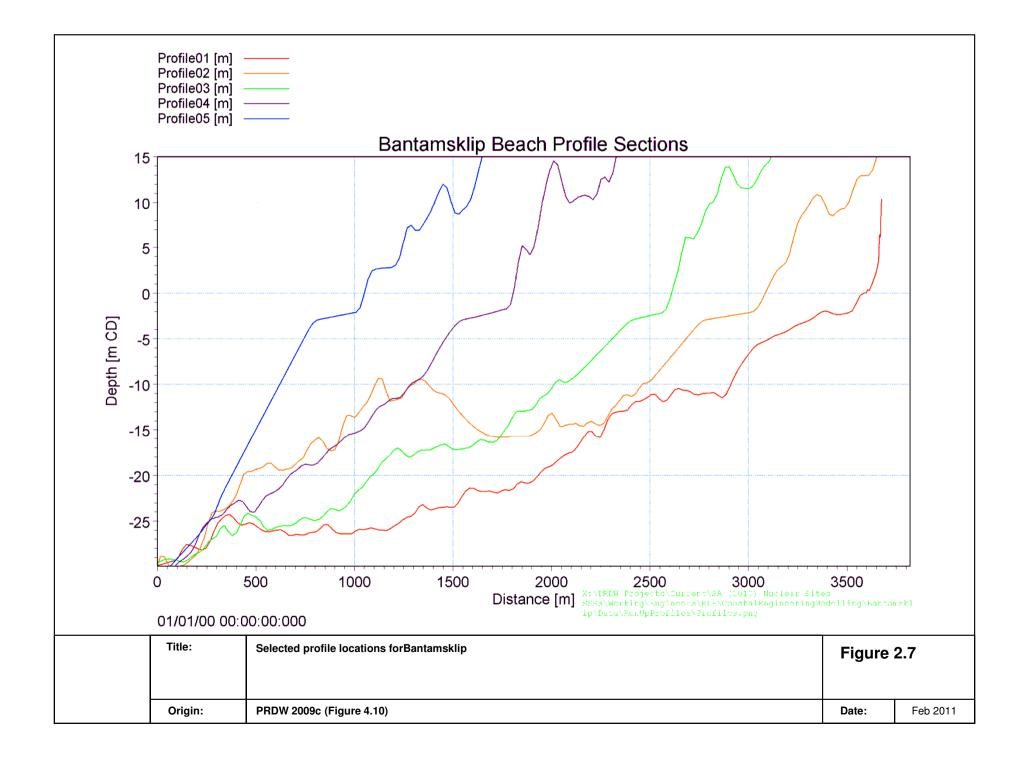


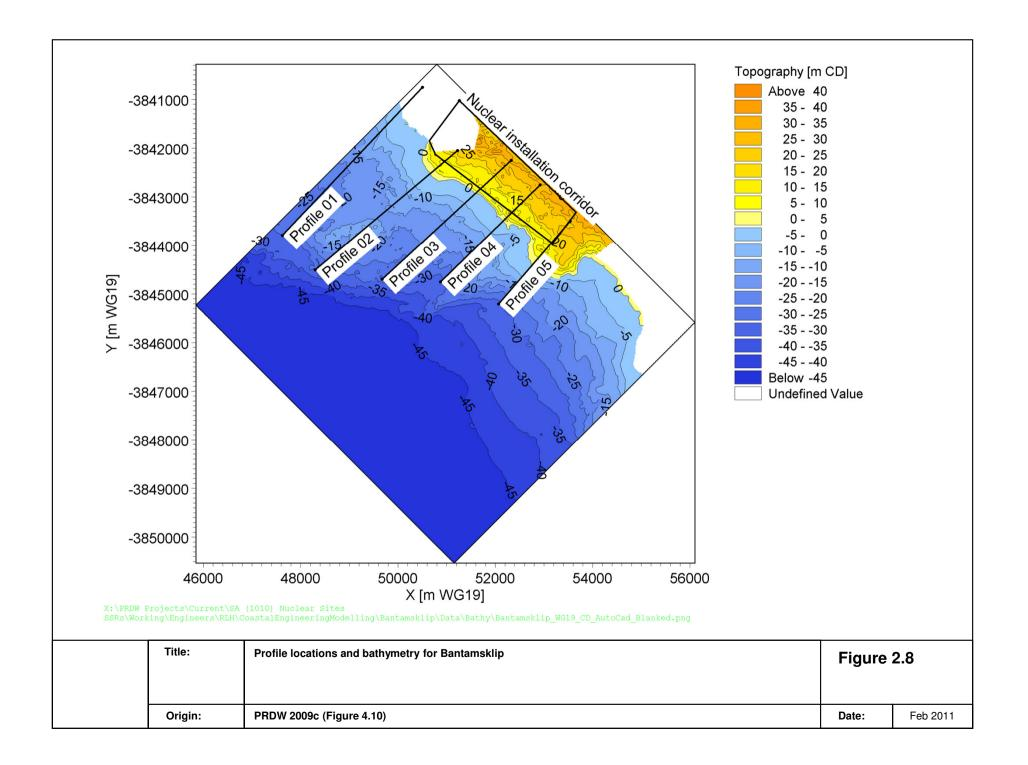


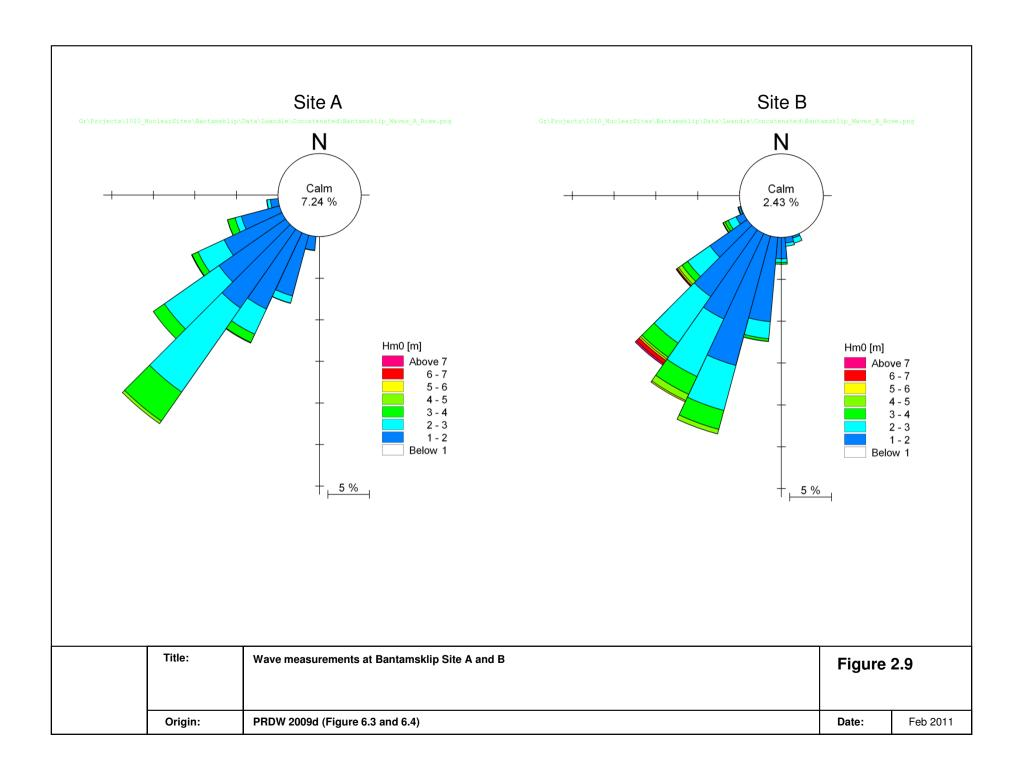


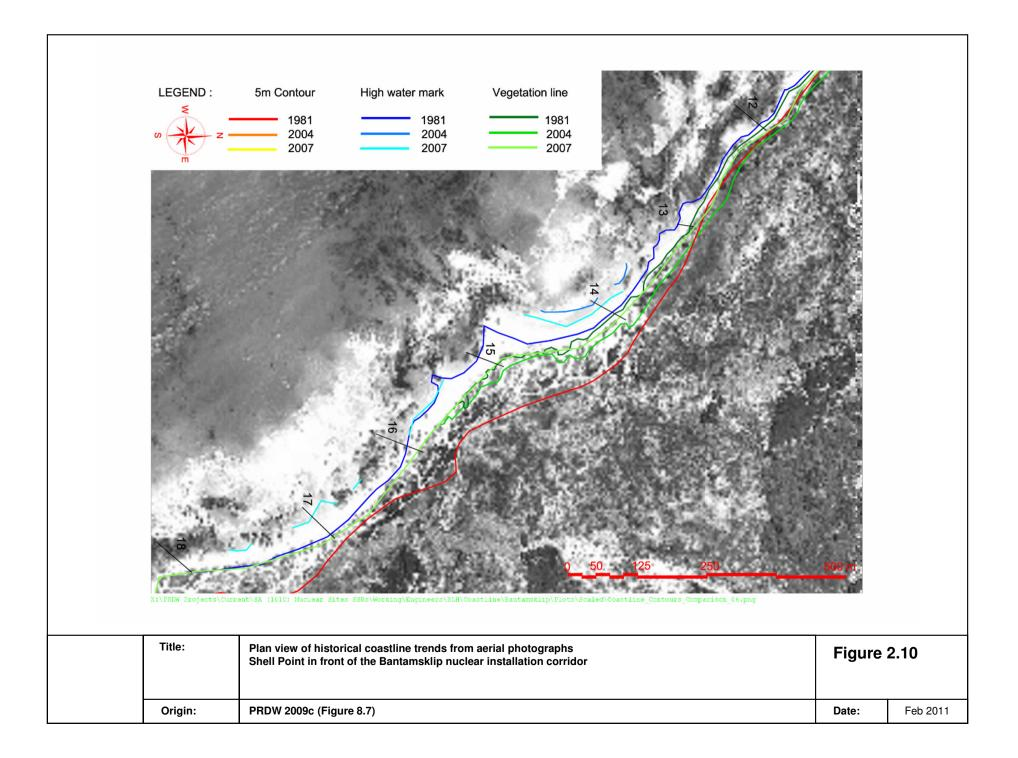


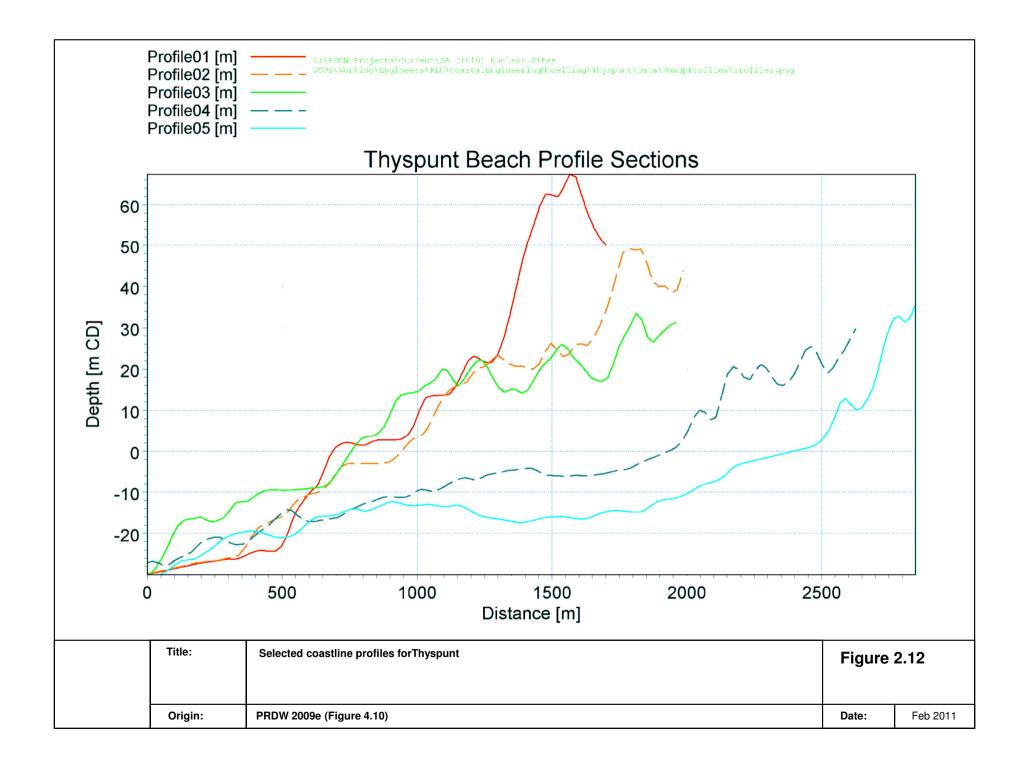


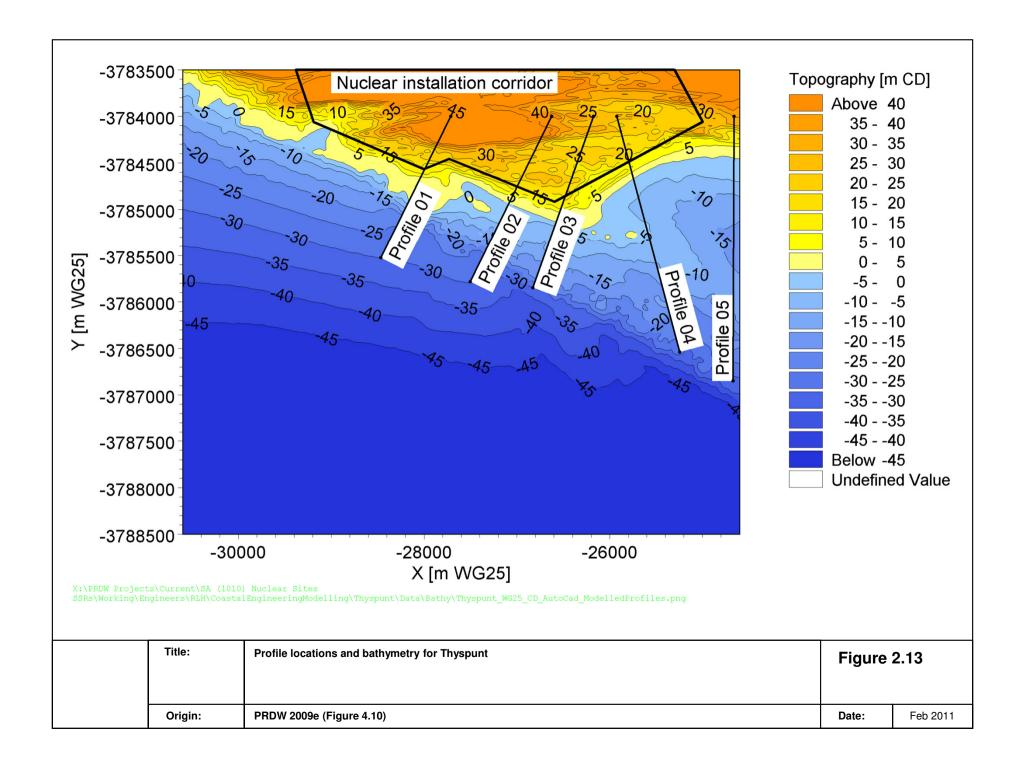


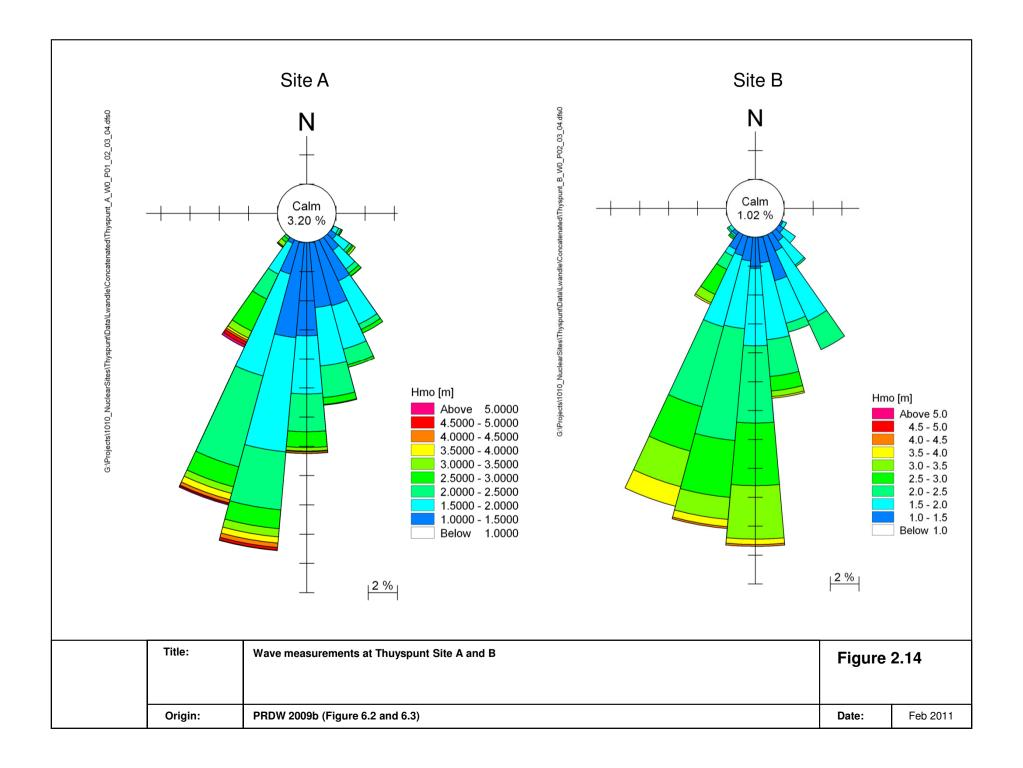


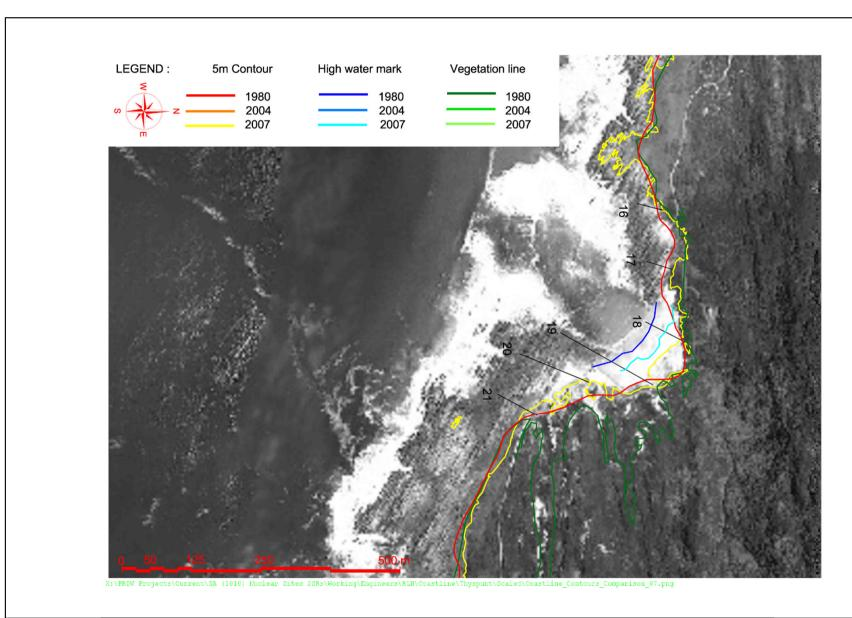












Title: Plan view of historical coastline trends from aerial photographs Thyspunt coast

Origin: PRDW 2009e (Figure 7.8)

Date: Feb 2011

