Appendix A: Maps

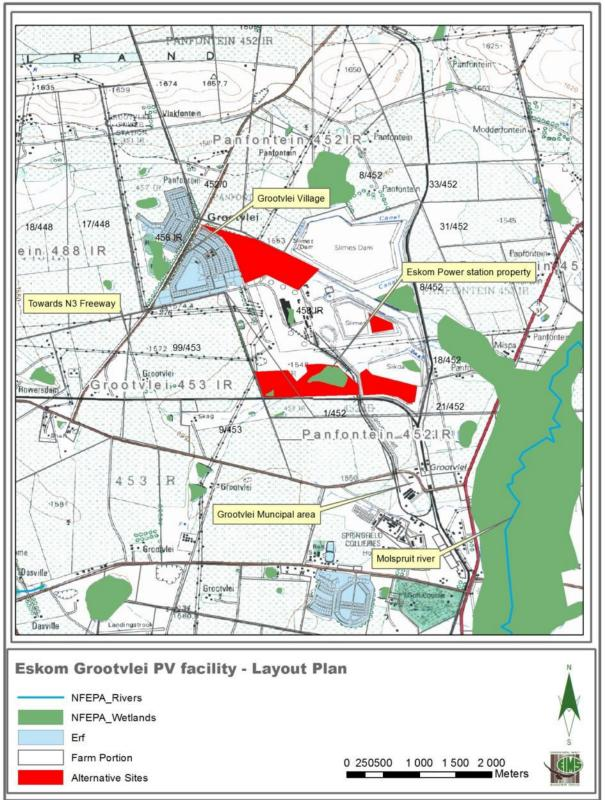


Figure 23: Locality Map

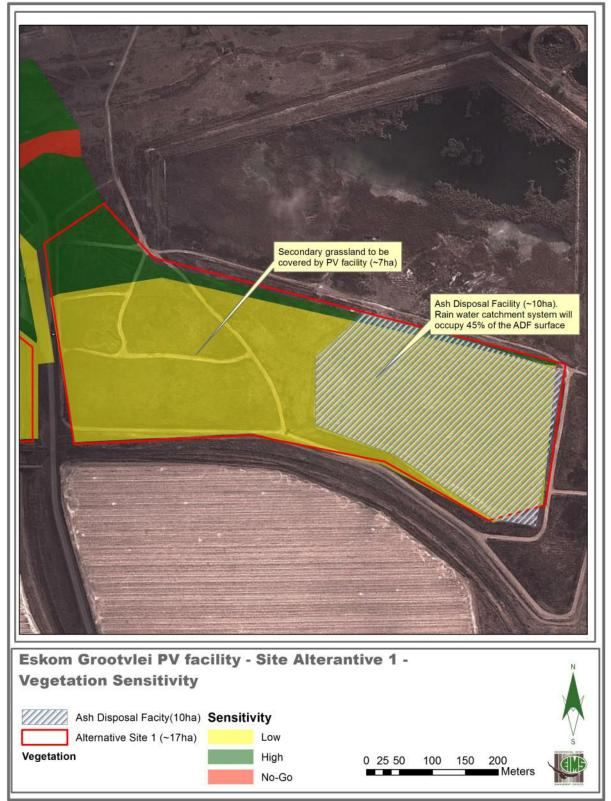
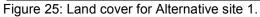


Figure 24: Sensitivity Map for Alternative site 1.








Figure 26: Proposed feasible power line routes.