

Phase 1 Heritage Impact Assessment Report

First Phase Heritage Impact Assessment for the Proposed Extension to the Camden Ash Disposal Facilities

Prepared By: G&A Heritage



Prepared For:
Zitholele Consulting





CREDIT SHEET

Project Director

STEPHAN GAIGHER (BA Hons, Archaeology, UP)

Principal Investigator for G&A Heritage

Member of ASAPA (Site Director Status)

SAHRA Accredited Heritage Practitioner

Tel.: (015) 516 1561 Cell.: 073 752 6583

E-mail: stephan@lajuma.com

Website: http://gaheritage.yolasite.com/

Report Author

STEPHAN GAIGHER

Disclaimer; Although all possible care is taken to identify all sites of cultural importance during the investigation of study areas, it is always possible that hidden or sub-surface sites could be overlooked during the study. G&A Heritage and its personnel will not be held liable for such oversights or for costs incurred as a result of such oversights.

SIGNED OFF BY: STEPHAN GAIGHER



MANAGEMENT SUMMARY

Site name and location: Camden Ash Disposal Extension, Ermelo, Mpumalanga.

Municipal Area: Gert Sibande District Municipality.

Developer: Eskom Generation (Pty) Ltd.

Consultant: G&A Heritage, PO Box 522, Louis Trichardt, 0920, South Africa. 38A Voster Str. Louis

Trichardt, 0920

Date of Report: 03 December 2011

The purpose of the management summary is to distil the information contained in the report into a format that can be used to give specific results quickly and facilitate management decisions. It is not the purpose of the management summary to repeat in shortened format all the information contained in the report, but rather to give a statement of results for decision making purposes.

Eskom is currently operating Camden Power Station as part of its electricity generation fleet. Throughout the operational life of the station, ash is generated. This ash is being disposed of in an authorised ash disposal site within the Camden Power Station premises.

The current ash disposal site has been providing disposal services for the last 44 years. This ash disposal site is now reaching the end of its life and as of the middle of 2014 a new ash disposal facility will be required. In order to establish a new ash disposal site within close proximity to the power station property and the current site, a site selection exercise in line with the Minimum Requirements for the Disposal of Waste by Landfill, Draft 3rd edition 2005 was undertaken to identify the most feasible site alternatives. Three separate alternatives were identified and evaluated. This document makes a recommendation regarding the option with the least cultural vulnerability.

The purpose of this heritage impact assessment is to outline the cultural heritage sensitivity of the proposed development area and to advise on mitigation should any heritage sites or landscapes be affected.

Findings

Several recent burial sites were identified on some of the alternatives.

No culturally sensitive landscape types could be identified within any of the study areas.

Alternative 2 is the only area with sites of any heritage significance.

Recommendations

.

Fatal Flaws

No fatal flaws were identified.



TABLE OF CONTENTS

Introduction	1
Alternative 1	3
Alternative 2	3
Alternative 3	4
Background Information	4
Proposed Camden Ash Disposal Expansion	4
Project Description	4
Site Location	5
Alternatives Considered	5
Methodology	5
Evaluating Heritage Impacts	5
Assessing Visual Impact	6
Assumptions and Restrictions	6
Regional Cultural Context	7
Paleontology	7
Stone Age	7
Iron Age	8
The Historic Era	8
Cultural Landscape	8
Assessment of Impacts	12
Activities that will affect the heritage environment	12
Alternative 1	12
Impact Statement	12
Paleontological sites	12
Archeological Sites	12



03/12/2011

Built Environment12
Cultural Landscape12
Alternative 214
Impact Statement14
Paleontological sites14
Archeological Sites14
Built Environment15
Cultural Landscape15
Alternative 316
Impact Statement17
Paleontological sites17
Archeological Sites17
Built Environment17
Cultural Landscape17
Resource Management Recommendations19
Resource Management Recommendations
-
Conclusion19
Conclusion



List of Figures

Figure 1: Landscape type	8
Figure 4: Site CAD001	19



List of Abbreviations

Вр	Before Present
EIA	Early Iron Age
ESA	Early Stone Age
Fm	Femtometre (10 ⁻¹⁵ m)
GPS	Geographic Positioning System
HIA	Heritage Impact Assessment
LIA	Late Iron Age
LSA	Late Stone Age
MYA	Million Years Ago
MSA	Middle Stone Age
NHRA	National Heritage Resources Act no 22 of 1999
SAHRA	South African Heritage Resource Agency
S&EIR	Scoping & Environmental Impact Reporting
Um	Micrometre (10 ⁻⁶ m)
WGS 84	





Project Resources

Heritage Impact Report

Heritage Impact Assessment Report for the Proposed Expansion of the Camden ash Disposal Facilities.

Introduction

Legislation and methodology

G&A Heritage was appointed by Zitholele Consulting to undertake a heritage impact assessment for the proposed expansion of the Camden Power Station Ash Disposal Facilities. Section 27(1) of the South African Heritage Resources Act (25 of 1999) requires that a heritage impact assessment is undertaken for:

- (a) construction of a road, wall, power line, pipeline, canal or other similar form of linear development or barrier exceeding 300 m in length;
- (b) construction of a bridge or similar structure exceeding 50 m in length; and
- (c) any development, or other activity which will change the character of an area of land, or water (1) exceeding 10 000 m² in extent;
 - (2) involving three or more existing erven or subdivisions thereof; or
 - (3) involving three or more erven, or subdivisions thereof, which have been consolidated within the past five years; or
- (d) the costs of which will exceed a sum set in terms of regulations; or
- (e) any other category of development provided for in regulations.

A heritage impact assessment is not limited to archaeological artefacts, historical buildings and graves. It is far more encompassing and includes intangible and invisible resources such as places, oral traditions and rituals. A heritage resource is defined as any place or object of cultural significance i.e. of aesthetic, architectural, historical, scientific, social, spiritual, linguistic or technological value or significance. This includes the following:

- (a) places, buildings, structures and equipment;
- (b) places to which oral traditions are attached or which are associated with living heritage;
- (c) historical settlements and townscapes;
- (d) landscapes and natural features;
- (e) geological sites of scientific or cultural importance;
- (f) archaeological and paleontological sites;
- (g) graves and burial grounds, including -
 - (1) ancestral graves,
 - (2) royal graves and graves of traditional leaders,
 - (3) graves of victims of conflict (iv) graves of important individuals,
 - (4) historical graves and cemeteries older than 60 years, and
 - (5) other human remains which are not covered under the Human Tissues Act, 1983 (Act No.65 of 1983 as amended);
- (h) movable objects, including;
 - (1) objects recovered from the soil or waters of South Africa including archaeological and paleontological objects and material, meteorites and rare geological specimens;
 - (2) ethnographic art and objects;
 - (3) military objects;
 - (4) objects of decorative art;
 - (5) objects of fine art;
 - (6) objects of scientific or technological interest;



- (7) books, records, documents, photographic positives and negatives, graphic, film or video material or sound recordings; and
- (8) any other prescribed categories, but excluding any object made by a living person;
- (i) battlefields:
- (j) traditional building techniques.

A 'place' is defined as:

- (a) A site, area or region;
- (b) A building or other structure (which may include equipment, furniture, fittings and articles associated with or connected with such building or other structure);
- (c) a group of buildings or other structures (which may include equipment, furniture, fittings and articles associated with or connected with such group of buildings or other structures); and (d) an open space, including a public square, street or park; and in relation to the management of a place, includes the immediate surroundings of a place.
- **'Structures**' means any building, works, device, or other facility made by people and which is fixed to land any fixtures, fittings and equipment associated therewith older than 60 years.

'Archaeological' means:

- (a) material remains resulting from human activity which are in a state of disuse and are in or on land and are older than 100 years, including artefacts, human and hominid remains and artificial features and structures;
- (b) rock art, being a form of painting, engraving or other graphic representation on a fixed rock surface or loose rock or stone, which was executed by human agency and is older than 100 years including any area within 10 m of such representation; and
- (c) wrecks, being any vessel or aircraft, or any part thereof, which was wrecked in South Africa, whether on land or in the maritime cultural zone referred to in section 5 of the Maritime Zones Act 1994 (Act 15 of 1994), and any cargo, debris or artefacts found or associated therewith, which are older than 60 years or which in terms of national legislation are considered to be worthy of conservation;
- (d) features, structures and artefacts associated with military history which are older than 75 years and the sites on which they are found.
- 'Paleontological' means any fossilised remains or fossil trace of animals or plants which lived in the geological past, other than fossil fuels or fossiliferous rock intended for industrial use, and any site which contains such fossilised remains or trace.
- 'Grave' means a place of interment and includes the contents, headstone or other marker of and any other structures on or associated with such place. The South African Heritage Resources Agency (SAHRA) will only issue a permit for the alteration of a grave if it is satisfied that every reasonable effort has been made to contact and obtain permission from the families concerned.

The removal of graves is subject to the following procedures as outlined by the SAHRA:

- Notification of the impending removals (using English, Afrikaans and local language media and notices at the grave site):
- Consultation with individuals or communities related or known to the deceased:
- Satisfactory arrangements for the curation of human remains and / or headstones in a museum, where applicable;
- Procurement of a permit from the SAHRA;
- Appropriate arrangements for the exhumation (preferably by a suitably trained archaeologist) and re-interment (sometimes by a registered undertaker, in a formally proclaimed cemetery):
- Observation of rituals or ceremonies required by the families.

The limitations and assumptions associated with this heritage impact assessment are as follows:

- Limited field investigations were performed on foot and by vehicle where access was readily available.
- Sites were evaluated by means of description of the cultural landscape, direct observations and analysis of written sources and available databases.
- It was assumed that the site layout as provided by Jones & Wagener is accurate.
- We assumed that the public participation process performed as part of the Scoping and



Environmental Impact Reporting (S&EIR) process was sufficiently encompassing not to be repeated in the Heritage Assessment Phase.

Alternative 1

Table 1. Impacts on the NHRA Sections

Act	Section	Description	Possible Impact	Action
National Heritage	34	Preservation of buildings	None	None
Resources Act		older than 60 years		
(NHRA)	35	Archaeological, paleontological and meteor sites	None	None
	36	Graves and burial sites	None	None
	37	Protection of public monuments	None	None
	38	Does activity trigger a HIA?	Yes	HIA

Table 2. NHRA Triggers

Action Trigger	Yes/No	Description
Construction of a road, wall, power line, pipeline, canal or other linear form of development or barrier exceeding 300m in length.	No	N/A
Construction of a bridge or similar structure exceeding 50m in length.	No	N/A
Development exceeding 5000 m ²	Yes	Ash disposal expansion
Development involving more than 3 erven or sub divisions	No	N/A
Development involving more than 3 erven or sub divisions that have been consolidated in the past 5 years	No	N/A
Re-zoning of site exceeding 10 000 m ²	No	N/A
Any other development category, public open space, squares, parks or recreational grounds	No	N/A

Alternative 2

Table 1. Impacts on the NHRA Sections

Act	Section	Description	Possible Impact	Action
National Heritage	34	Preservation of buildings	None	None
Resources Act		older than 60 years		
(NHRA)	35	Archaeological, paleontological and meteor sites	None	None
	36	Graves and burial sites	Graveyard at site 1	Removal of graves
	37	Protection of public monuments	None	None
	38	Does activity trigger a HIA?	Yes	HIA

Table 2. NHRA Triggers

Action Trigger	Yes/No	Description
Construction of a road, wall, power line, pipeline, canal or other linear form of development or barrier exceeding 300m in length.	No	N/A
Construction of a bridge or similar structure exceeding 50m in length.	No	N/A
Development exceeding 5000 m ²	Yes	Ash disposal expansion



Development involving more than 3 erven or sub divisions	No	N/A
Development involving more than 3 erven or sub divisions	No	N/A
that have been consolidated in the past 5 years		
Re-zoning of site exceeding 10 000 m ²	No	N/A
Any other development category, public open space,	No	N/A
squares, parks or recreational grounds		

Alternative 3

Table 1. Impacts on the NHRA Sections

Act	Section	Description	Possible Impact	Action
National Heritage Resources Act	34	Preservation of buildings older than 60 years	None	None
(NHRA)	35	Archaeological, paleontological and meteor sites	No impact	None
	36	Graves and burial sites	None	None
	37	Protection of public monuments	None	None
	38	Does activity trigger a HIA?	Yes	HIA

Table 2. NHRA Triggers

Action Trigger	Yes/No	Description
Construction of a road, wall, power line, pipeline, canal or	No	N/A
other linear form of development or barrier exceeding 300m		
in length.		
Construction of a bridge or similar structure exceeding 50m	No	N/A
in length.		
Development exceeding 5000 m ²	Yes	Ash disposal expansion
Development involving more than 3 erven or sub divisions	No	N/A
Development involving more than 3 erven or sub divisions	No	N/A
that have been consolidated in the past 5 years		
Re-zoning of site exceeding 10 000 m ²	No	N/A
Any other development category, public open space,	No	N/A
squares, parks or recreational grounds		

Background Information

Proposed Camden Ash Disposal Expansion

Project Description

The proposed project is the extension of ash disposal facilities and associated infrastructure for the Camden Power Station. The ash disposal facility as well as its infrastructure is briefly described below.

Proposed Ash Disposal Site

The following components of the ash disposal site are being taken into consideration:

- · The lifespan of the facility;
- · Footprint of the facility (groundspace);
- · Height of the facility (airspace);
- · Type of waste (ash and brine) to be disposed as well as the volumes (waste stream analysis); and
- · Geotechnical, hydrogeological conditions and foundation design.

Footprint and lifespan of the facility

The new ash disposal site will need to cater for an estimated 12,86 million m3 of ash up to 2023 plus 5 years contingency. It is estimated that the extension / new site will be in the order of 100 ha depending on



the height of the facility. Additional structures *inter alia* ash water return dams and channels, roads and fences will increase the footprint by an estimated 20 ha. The design of the facility will be completed during the EIA phase.

Height of the facility

According to Eskom policy the height of a facility and the rate of rise are critical to ensure that an ash disposal site is operated safely. The available footprint will influence the height of the new facility.

Sources of Waste to be disposed

The waste that requires disposal on the ash disposal facilities originates from two main sources:

- Camden Power Station: fly ash and coarse ash from coal burning operations; and
- Camden Power Station Reverse Osmosis (RO) water treatment plant: brine salts;

The ash and brine received by the current site is transported via pipelines to the ash disposal site from the various source areas. It should be noted that the ash is a wet ash and this slurry is pumped to an ash dam, from where the water enters the ash return water dam (De Jagers pan) before recycling to the plant. The power station is in the process of constructing the reverse osmosis plant mentioned above. Once operational some of the water will be transported to the RO plant for treatment prior to entering the power station.

Site Location

The proposed project is located at the existing Camden Power Station 12 km from Ermelo in the Mpumalanga Province. Please refer to Addendum B for an illustration of the location of the site.

Alternatives Considered

Two alternatives were considered

- The original alignment to the south of the current alignment.
- No-go option where no development takes place.

Methodology

This study defines the heritage component of the S&EIR process being undertaken for the Camden Ash Disposal Extension Project. It is described as a first phase (HIA). This report attempts to evaluate both the accumulated heritage knowledge of the area as well as information derived from direct physical observations.

Evaluating Heritage Impacts

A combination of document research as well as the determination of the geographic suitability of areas and the evaluation of aerial photographs determined which areas could and should be accessed.

After plotting of the site on a GPS the areas were accessed using suitable combinations of vehicle access and access by foot. Vehicular access was facilitated by the client to comply with the mine's safety standards.

Sites were documented by digital photography and geo-located with GPS readings using the WGS 84 datum.

Further techniques (where possible) included interviews with local inhabitants, visiting local museums and information centers and discussions with local experts. All this information was combined with information from an extensive literature study as well as the result of archival studies based on the SAHRA provincial databases.

Geological maps guided investigations into the paleontological riches of the area.



Assessing Visual Impact

Visual impacts of developments result when sites that are culturally celebrated are visually affected by a development. The exact parameters for the determination of visual impacts have not yet been rigidly defined and are still mostly open to interpretation. CNdV Architects and The Department of Environmental Affairs and Development Planning (2006) have developed some guidelines for the management of the visual impacts of wind turbines in the Western Cape, although these have not yet been formalised. In these guidelines they recommend a buffer zone of 1km around significant heritage sites to minimise the visual impact.

Assumptions and Restrictions

- It is assumed that the SAHRA database locations are correct
- It is assumed that the paleontological information collected for the project is comprehensive.
- It is assumed that the social impact assessment and public participation process of the S&EIR will result in the identification of any intangible sites of heritage potential.





Project Resources

Heritage Indicators within the receiving Environment Regional Cultural Context

Paleontology

The Barberton Greenstone Belt (BGB) is a geological formation in Mpumalanga that has produced some of the oldest evidence of life anywhere in the World. This formation is not limited to the Barberton area and several versions of it are found close to the study area. These include the Kromberg, Onverwacht and Hoogenoeg sites. The BGB comprises 5 to 6 km of predominantly komatitic and basaltic pillow lavas and sheet flows and related intrusions that are interlayered with cherts and overlain by cherts, banded iron formations, and shales. This magmatic sequence has been interpreted to represent 3480- to 3220-million-year-old oceanic crust and island arc assemblages. These rocks have undergone metamorphism from prehnite-pumpellyite to green-schist facies. Within the originally glassy rims of many BGB pillow lavas, dense populations of mineralized tubular structures 1 to 9 um in width (average width, 4 Fm) and up to 200 Fm in length (average length, 50 Fm) are observed. These structures consist of fine-grained titanite and extend away from healed fractures along which seawater once flowed.

Stone Age

This area is home to all three of the known phases of the Stone Age, namely: the Early- (2.5 million – 250 000 years ago), Middle- (250 000 – 22 000 years ago) and Late Stone Age (22 000 – 200 years ago). The Late Stone Age in this area also contains sites with rock art from the San and Khoi San cultural groups. Early to Middle Stone Age sites are uncommon in this area, however rock-art sites and Late Stone Age sites are much better known.

No substantial number of Stone Age sites from any period of the Stone Age is however known to exist in this specific area – primarily as a result of a lack of research and general ignorance amongst the layman in recognizing stone tools that often may occur on the surface of the earth. However, it is possible that the first humans in the Ermelo area may have been preceded by Homo erectus, who roamed large parts of the world during the Aucheulian period of the Early Stone Age, 500 000 years ago. The forbearer of H. erectus, Australopithecus, considered to be the earliest ancestor of humans, lived in the Blaauwbank Valley around Krugersdorp (today part of the Cradle of Humankind – a World Heritage Site) several million years ago.

During the Middle Stone Age, 200 000 years ago, modern man or Homo sapiens emerged, manufacturing a wider range of tools, with technologies more advanced than those from earlier periods. This enabled skilled hunter-gatherer bands to adapt to different environments. From this time onwards, rock shelters and caves were used for occupation and reoccupation over very long periods of time.

The Late Stone Age, considered to have started some 20 000 years ago, is associated with the predecessors of the San and Khoi Khoi. Stone Age hunter-gatherers lived well into the 19th century in some places in SA, but may not have been present in the Ermelo area when the first European colonists crossed the Vaal River during the early part of the 19th century. Stone Age sites may occur all over the area where an unknown number may have been obliterated by mining activities, urbanisation,



industrialisation, agriculture and other development activities during the past decades.

Iron Age

A considerable number of Late Iron Age, stone walled sites, dating from the 18th and the 19th centuries (some of which may have been occupied as early as the 16th century), occur along and on top of rocky ridges. These settlements and features in these sites, such as huts, were built with dry stone, reed and clay available from the mountain (Mason 1968, 1986).

Stone walled settlements are concentrated in clusters of sites and sometimes are dispersed over large areas making them vulnerable to developments of various kinds. A site consists of a circular or elliptical outer wall that is composed of a number of scalloped walls facing inwards towards one or more enclosures. Whilst the outer scalloped walls served as dwelling quarters for various family groups, cattle, sheep and goat were stock in the centrally located enclosures. Huts with clay walls and floors were built inside the dwelling units. Pottery and metal items are common on the sites. However, iron and copper were not produced locally on these sites.

The Historic Era

This area is well known for its rich historic character and contains sites connected with several historic military and political conflicts. Historic cemeteries (victim of conflict sites), provincial and private museums, battlefield sites and other historic sites are found here.

Cultural Landscape


The main cultural landscape type associated with this area is one of heavy industrial and mining activities combined with agricultural activities and power generation. The mine dumps visible from the site adds to the atmosphere of mining and exploration. This cultural identity has grown to such an extent that it overshadows any previous cultural identity that the area might have had in the past.

The cultural landscape for this area is also richly associated with the colonial period as well as its violent past. A unique stone architectural heritage was established in the Eastern Highveld from the second half of the 19th century well into the early 20th century. During this time period stone was used to build farmsteads and dwellings, both in urban and in rural areas. Although a contemporary stone architecture also existed in the Karoo and in the Eastern Free State Province of South Africa a wider variety of stone types were used in the Eastern Highveld. These included sandstone, ferricrete (.ouklip.), dolerite (.blouklip.), granite, shale and slate.

The origins of a vernacular stone architecture in the Eastern Highveld may be ascribed to various reasons of which the ecological characteristics of the region may be the most important. Whilst this region is generally devoid of any natural trees which could be used as timber in the construction of farmsteads, outbuildings, cattle enclosures and other structures, the scarcity of fire wood also prevented the manufacture of baked clay bricks. Consequently stone served as the most important building material in the Eastern Highveld.



03/12/2011



Landscape type





Impact Assessment

Measuring and Evaluating the Cultural Sensitivity of the Study Area

In 2003 the SAHRA compiled the following guidelines to evaluate the cultural significance of individual heritage resources:

TYPE OF RESOURCE

- Place
- Archaeological Site
- Structure
- Grave
- Paleontological Feature
- Geological Feature

TYPE OF SIGNIFICANCE

1. HISTORIC VALUE

It is important in the community, or pattern of history

- o Important in the evolution of cultural landscapes and settlement patterns
- o Important in exhibiting density, richness or diversity of cultural features illustrating the human occupation and evolution of the nation, province, region or locality.
- Important for association with events, developments or cultural phases that have had a significant role in the human occupation and evolution of the nation, province, region or community.
- Important as an example for technical, creative, design or artistic excellence, innovation or achievement in a particular period.

It has strong or special association with the life or work of a person, group or organisation of importance in history

 Importance for close associations with individuals, groups or organisations whose life, works or activities have been significant within the history of the nation, province, region or community.

It has significance relating to the history of slavery

o Importance for a direct link to the history of slavery in South Africa.

2. AESTHETIC VALUE

It is important in exhibiting particular aesthetic characteristics valued by a community or cultural group.

- Important to a community for aesthetic characteristics held in high esteem or otherwise valued by the community.
- Importance for its creative, design or artistic excellence, innovation or achievement.
- Importance for its contribution to the aesthetic values of the setting demonstrated by a landmark quality or having impact on important vistas or otherwise contributing to the identified aesthetic qualities of the cultural environs or the natural landscape within which it is located.
- In the case of an historic precinct, importance for the aesthetic character created by the individual components which collectively form a significant streetscape, townscape or cultural environment.

3. SCIENTIFIC VALUE

It has potential to yield information that will contribute to an understanding of natural or cultural heritage



- Importance for information contributing to a wider understanding of natural or cultural history by virtue of its use as a research site, teaching site, type locality, reference or benchmark site.
- Importance for information contributing to a wider understanding of the origin of the universe or of the development of the earth.
- Importance for information contributing to a wider understanding of the origin of life; the development of plant or animal species, or the biological or cultural development of hominid or human species.
- o Importance for its potential to yield information contributing to a wider understanding of the history of human occupation of the nation, Province, region or locality.
- It is important in demonstrating a high degree of creative or technical achievement at a particular period
- Importance for its technical innovation or achievement.

4. SOCIAL VALUE

- It has strong or special association with a particular community or cultural group for social, cultural or spiritual reasons
- o Importance as a place highly valued by a community or cultural group for reasons of social, cultural, religious, spiritual, symbolic, aesthetic or educational associations.
- o Importance in contributing to a community's sense of place.

DEGREES OF SIGNIFICANCE

1. RARITY

It possesses uncommon, rare or endangered aspects of natural or cultural heritage.

- Importance for rare, endangered or uncommon structures, landscapes or phenomena.

2. REPRESENTIVITY

- It is important in demonstrating the principal characteristics of a particular class of natural or cultural places or objects.
- Importance in demonstrating the principal characteristics of a range of landscapes or environments, the attributes of which identify it as being characteristic of its class.
- Importance in demonstrating the principal characteristics of human activities (including way of life, philosophy, custom, process, land-use, function, design or technique) in the environment of the nation, province, region or locality.

The table below illustrates how a site's heritage significance is determined

	<u> </u>		
Spheres of Significance	High	Medium	Low
International			
National			
Provincial			
Regional			
Local			
Specific Community			

What other similar sites may be compared to this site?



Assessment of Impacts

Activities that will affect the heritage environment

Alternative 1

Impact Statement

Paleontological sites

No paleontological sites of high value could be identified. Paleontological sites could be affected if bedrock was to be disturbed during the excavation activities.

Mitigation

Paleontological monitoring during excavation activities where bedrock is to be disturbed.

Archeological Sites

None

Mitigation

Due to the extent of this development and the location of the site, it is recommended that archaeological monitoring of the excavations should be performed during the construction phase.

Built Environment

Some modern structures associated with farming were identified on the property and these include;

- Brick outbuildings (modern)
- Metal chicken runs (modern)
- Barb-wire fences (modern)
- Concrete watering troughs (modern)
- Concrete reservoirs (modern)
- Dirt roads (modern)
- Footpaths

Mitigation

Although most of these structures will be destroyed during the construction activities associated with the development of the ash facility, none of them are of such high cultural value that any mitigation is recommended.

Cultural Landscape

The following landscape types were identified during the study.

Landscape Type	Description	Occurrence still possible?	Identified on site?
1 Paleontological	Mostly fossil remains. Remains include microbial fossils such as found in Baberton Greenstones	Yes, sub- surface	No
2 Archaeological	Evidence of human occupation associated with the following phases – Early-, Middle-, Late Stone Age, Early-, Late Iron Age, Pre-Contact Sites, Post-Contact Sites	Yes, sub- surface	No
3 Historic Built Environment	 Historical townscapes/streetscapes Historical structures; i.e. older than 60 years Formal public spaces Formally declared urban conservation areas Places associated with social identity/displacement 	No	No
4 Historic Farmland	These possess distinctive patterns of settlement and historical features such as:	Yes	Yes, reservoirs.



т			
	- Historical farm yards		furrows,
	 Historical farm workers villages/settlements 		pathways.
	 Irrigation furrows 		
	 Tree alignments and groupings 		
	 Historical routes and pathways 		
	 Distinctive types of planting 		
	 Distinctive architecture of cultivation e.g. 		
	planting blocks, trellising, terracing,		
	ornamental planting.		
5 Historic rural	- Historic mission settlements	No	No
town	- Historic townscapes		
6 Pristine natural	Historical patterns of access to a natural	No	No
landscape	amenity		1.10
andocapo	Formally proclaimed nature reserves		
	- Evidence of pre-colonial occupation		
	- Scenic resources, e.g. view corridors, viewing		
	sites, visual edges, visual linkages		
	- Historical structures/settlements older than 60		
	years		
	 Pre-colonial or historical burial sites 		
	 Geological sites of cultural significance. 		
7 Relic	 Past farming settlements 	No	No
Landscape	 Past industrial sites 		
	 Places of isolation related to attitudes to 		
	medical treatment		
	- Battle sites		
	- Sites of displacement,		
8 Burial grounds	- Pre-colonial burials (marked or unmarked,	No	No
and grave sites	known or unknown)		
and grave once	Historical graves (marked or unmarked, known		
	or unknown)		
	- Graves of victims of conflict		
	- Human remains (older than 100 years)		
	- Associated burial goods (older than 100 years)		
0.4	- Burial architecture (older than 60 years)	1	
9 Associated	- Sites associated with living heritage e.g.	No	No
Landscapes	initiation sites, harvesting of natural resources		
	for traditional medicinal purposes		
	 Sites associated with displacement & 		
	contestation		
	 Sites of political conflict/struggle 		
	 Sites associated with an historic event/person 		
	 Sites associated with public memory 		
10 Historical	 Setting of the yard and its context 	No	No
Farmyard	 Composition of structures 		
•	 Historical/architectural value of individual 		
	structures		
	- Tree alignments		
	- Views to and from		
	- Axial relationships		
	- System of enclosure, e.g. defining walls		
	System of enclosure, e.g. defining wansSystems of water reticulation and irrigation,		
	e.g. furrows		
	- Sites associated with slavery and farm labour		
	 Colonial period archaeology 	1	
11 Historic	 Historical prisons 	No	No
11 Historic institutions	- Hospital sites	No	No
		No	No
	- Hospital sites	No	No



13 Amenity	- View sheds	No	No
landscape	- View points		
	 Views to and from 		
	- Gateway conditions		
	 Distinctive representative landscape conditions 		
	- Scenic corridors		

Mitigation

It is recommended that the development designs take into account the positive and negative characteristics of the existing cultural landscape type and that they endeavor to promote the positive aspects while at the same time mitigating the negative aspects.

Alternative 2

Post-Contact Heritage

Nature of Impacts: The development of the ash facility could negatively affect the graveyard site located at CAD 001 through earthmoving activities. The structural foundation remains found here could also be negatively affected by excavation and road building activities.

Extent of Impacts: Localised damage to the site (see Impact Statement section for application).

Nature of Impact: Possible post-contact site could be damaged locally by excavation activities				
	Without Mitigation With Mitigation			
Extent	Local	Local		
Duration	Long term	Long term		
Magnitude	High	Low		
Probability	Probable	Improbable		
Significance	High	High		
Status	Negative	Positive		
Reversibility	Irreversible	Irreversible		
Irreplaceable loss of resource	Yes	No		
Can impacts be mitigated	No	Yes		
Mitigation	Relocate graveyard			
Cumulative impacts	None			
Residual impacts	Local negativity towards Eskom activities			

Impact Statement

Paleontological sites

No paleontological sites of high value could be identified. Paleontological sites could be affected if bedrock was to be disturbed during the trenching activities.

Mitigation

Paleontological monitoring during excavation activities where bedrock is to be disturbed.

Archeological Sites

One site of archaeological importance was identified in the study area. This is a small graveyard with at least five graves. This site has a high, local significance.

Mitigation

Due to the extent of this development and the location of the site, it is recommended that the burial site be relocated should this Alternative be chosen.



Built Environment

Some modern structures associated with farming were identified on the property and these include;

- Brick outbuildings (modern)
- Metal chicken runs (modern)
- Barb-wire fences (modern)
- Concrete watering troughs (modern)
- Concrete reservoirs (modern)
- Dirt roads (modern)
- Footpaths

Mitigation

Although most of these structures will be destroyed during the construction activities associated with the development of the ash facility, none of them are of such high cultural value that any mitigation is recommended.

Cultural Landscape

The following landscape types were identified during the study.

Landscape Type	Description	Occurrence still possible?	Identified on site?
1 Paleontological	Mostly fossil remains. Remains include microbial fossils such as found in Baberton Greenstones	Yes, sub- surface	No
2 Archaeological	Evidence of human occupation associated with the following phases – Early-, Middle-, Late Stone Age, Early-, Late Iron Age, Pre-Contact Sites, Post-Contact Sites	Yes, sub- surface	No
3 Historic Built Environment	 Historical townscapes/streetscapes Historical structures; i.e. older than 60 years Formal public spaces Formally declared urban conservation areas Places associated with social identity/displacement 	No	No
4 Historic Farmland	These possess distinctive patterns of settlement and historical features such as: - Historical farm yards - Historical farm workers villages/settlements - Irrigation furrows - Tree alignments and groupings - Historical routes and pathways - Distinctive types of planting - Distinctive architecture of cultivation e.g. planting blocks, trellising, terracing, ornamental planting.	Yes	Yes, reservoirs, furrows, pathways.
5 Historic rural town	Historic mission settlements Historic townscapes	No	No
6 Pristine natural landscape	 Historical patterns of access to a natural amenity Formally proclaimed nature reserves Evidence of pre-colonial occupation Scenic resources, e.g. view corridors, viewing sites, visual edges, visual linkages Historical structures/settlements older than 60 years Pre-colonial or historical burial sites Geological sites of cultural significance. 	No	No
7 Relic Landscape	 Past farming settlements Past industrial sites Places of isolation related to attitudes to 	No	No



	Prolitication of		
	medical treatment		
	- Battle sites		
	- Sites of displacement,		
8 Burial grounds	 Pre-colonial burials (marked or unmarked, 	Yes	Yes, five
and grave sites	known or unknown)		marked
	 Historical graves (marked or unmarked, known 		graves at
	or unknown)		site CAD
	 Graves of victims of conflict 		001
	 Human remains (older than 100 years) 		
	 Associated burial goods (older than 100 years) 		
	 Burial architecture (older than 60 years) 		
9 Associated	 Sites associated with living heritage e.g. 	No	No
Landscapes	initiation sites, harvesting of natural resources		
,	for traditional medicinal purposes		
	- Sites associated with displacement &		
	contestation		
	 Sites of political conflict/struggle 		
	- Sites associated with an historic event/person		
	- Sites associated with public memory		
10 Historical	- Setting of the yard and its context	No	No
Farmyard	- Composition of structures		
. a.iiiyaia	Historical/architectural value of individual		
	structures		
	- Tree alignments		
	- Views to and from		
	- Axial relationships		
	- System of enclosure, e.g. defining walls		
	- Systems of water reticulation and irrigation,		
	e.g. furrows		
	- Sites associated with slavery and farm labour		
	- Colonial period archaeology		
11 Historic	- Historical prisons	No	No
institutions	- Hospital sites	INU	INU
ii iotitutioi io			
	- Historical school/reformatory sites		
40 Coopie views!	- Military bases	No	No
12 Scenic visual	- Scenic routes	No	No
13 Amenity	- View sheds	No	No
landscape	- View points		
	- Views to and from		
	- Gateway conditions		
	- Distinctive representative landscape conditions		
	- Scenic corridors		

Mitigation

It is recommended that the development designs take into account the positive and negative characteristics of the existing cultural landscape type and that they endeavor to promote the positive aspects while at the same time mitigating the negative aspects.

Impact Assessment Matrix

NHRA Class	Identification		Significance	Impac	Recommendations
	Site	GPS		t	
Graves and Burial	CAD 001	26° 37' 51" S	High	Severe	Relocate graveyard
Grounds		39° 04' 36" E			

Alternative 3



Impact Statement

Paleontological sites

No paleontological sites of high value could be identified. Paleontological sites could be affected if bedrock was to be disturbed during the excavation activities.

Mitigation

Paleontological monitoring during excavation activities where bedrock is to be disturbed.

Archeological Sites

None

Mitigation

Due to the extent of this development and the location of the site, it is recommended that archaeological monitoring of the excavations should be performed during the construction phase.

Built Environment

Some modern structures associated with farming were identified on the property and these include;

- Brick outbuildings (modern)
- Metal chicken runs (modern)
- Barb-wire fences (modern)
- Concrete watering troughs (modern)
- Concrete reservoirs (modern)
- Dirt roads (modern)
- Footpaths

Mitigation

Although most of these structures will be destroyed during the construction activities associated with the development of the ash facility, none of them are of such high cultural value that any mitigation is recommended.

Cultural Landscape

The following landscape types were identified during the study.

Landscape Type	Description	Occurrence still possible?	Identified on site?	
1 Paleontological	Mostly fossil remains. Remains include microbial fossils such as found in Baberton Greenstones	Yes, sub- surface	No	
2 Archaeological	Evidence of human occupation associated with the following phases – Early-, Middle-, Late Stone Age, Early-, Late Iron Age, Pre-Contact Sites, Post-Contact Sites	Yes, sub- surface	No	
3 Historic Built Environment	 Historical townscapes/streetscapes Historical structures; i.e. older than 60 years Formal public spaces Formally declared urban conservation areas Places associated with social identity/displacement 	No	No	
4 Historic Farmland	These possess distinctive patterns of settlement and historical features such as: - Historical farm yards - Historical farm workers villages/settlements - Irrigation furrows - Tree alignments and groupings - Historical routes and pathways - Distinctive types of planting - Distinctive architecture of cultivation e.g.	Yes	Yes, reservoirs, furrows and pathways.	



	planting blocks, trellising, terracing,		
5 Historic rural	ornamental planting Historic mission settlements	No	No
town	- Historic townscapes	INO	INO
6 Pristine natural	Historical patterns of access to a natural	No	No
landscape	amenity		
	 Formally proclaimed nature reserves 		
	 Evidence of pre-colonial occupation 		
	- Scenic resources, e.g. view corridors, viewing		
	sites, visual edges, visual linkages		
	 Historical structures/settlements older than 60 years 		
	- Pre-colonial or historical burial sites		
	- Geological sites of cultural significance.		
7 Relic	- Past farming settlements	No	No
Landscape	- Past industrial sites		
	 Places of isolation related to attitudes to 		
	medical treatment		
	- Battle sites		
9 Duriol groupdo	 Sites of displacement, Pre-colonial burials (marked or unmarked, 	No	No
8 Burial grounds and grave sites	 Pre-colonial burials (marked or unmarked, known or unknown) 	INO	INO
and grave sites	Historical graves (marked or unmarked, known		
	or unknown)		
	- Graves of victims of conflict		
	 Human remains (older than 100 years) 		
	- Associated burial goods (older than 100 years)		
	- Burial architecture (older than 60 years)		
9 Associated	- Sites associated with living heritage e.g.	No	No
Landscapes	initiation sites, harvesting of natural resources for traditional medicinal purposes		
	- Sites associated with displacement &		
	contestation		
	- Sites of political conflict/struggle		
	- Sites associated with an historic event/person		
	- Sites associated with public memory		
10 Historical	- Setting of the yard and its context	No	No
Farmyard	- Composition of structures		
	- Historical/architectural value of individual		
	structures - Tree alignments		
	- Views to and from		
	- Axial relationships		
	- System of enclosure, e.g. defining walls		
	 Systems of water reticulation and irrigation, 		
	e.g. furrows		
	- Sites associated with slavery and farm labour		
44 Historia	- Colonial period archaeology	No	No
11 Historic institutions	Historical prisonsHospital sites	NO	No
Institutions	Historical school/reformatory sites		
	- Military bases		
12 Scenic visual	- Scenic routes	No	No
13 Amenity	- View sheds	No	No
landscape	- View points		
	- Views to and from		
	- Gateway conditions		
	 Distinctive representative landscape conditions Scenic corridors 		
	- 0001110015	1	



Mitigation

It is recommended that the development designs take into account the positive and negative characteristics of the existing cultural landscape type and that they endeavor to promote the positive aspects while at the same time mitigating the negative aspects.

Resource Management Recommendations

Although unlikely, sub-surface remains of heritage sites could still be encountered during the construction activities associated with the project. Such sites would offer no surface indication of their presence due to the high state of alterations in some areas as well as heavy plant cover in other areas. The following indicators of unmarked sub-surface sites could be encountered:

- Ash deposits (unnaturally grey appearance of soil compared to the surrounding substrate);
- Bone concentrations, either animal or human;
- Ceramic fragments such as pottery shards either historic or pre-contact;
- Stone concentrations of any formal nature.

The following recommendations are given should any sub-surface remains of heritage sites be identified as indicated above:

- All operators of excavation equipment should be made aware of the possibility of the occurrence
 of sub-surface heritage features and the following procedures should they be encountered.
- All construction in the immediate vicinity (50m radius of the site) should cease.
- The heritage practitioner should be informed as soon as possible.
- In the event of obvious human remains the South African Police Services (SAPS) should be notified.
- Mitigation measures (such as refilling etc.) should not be attempted.
- The area in a 50m radius of the find should be cordoned off with hazard tape.
- Public access should be limited.
- The area should be placed under guard.
- No media statements should be released until such time as the heritage practitioner has had sufficient time to analyze the finds.

Conclusion

This study focussed on the evaluation of three alternative sites for the placement of the extended Camden Ash Disposal site. The cultural significance of the sites were evaluated and based on this evaluation the following recommendation is given. It is anticipated that the development of Alternative 2 will have the most dramatic impact on the cultural heritage of the area. Alternatives 1 and 3 have similarly low cultural significance and the impact resulting from their development should be the same. From a cultural heritage point of view then either Alternative 1 or Alternative 2 will be the option with the least impact on the cultural significance of the area.

Due to the anticipated level of excavation for the ash disposal facility it is also recommended that an archaeologist is on site during the construction phase to monitor possible sub-surface features. Where bedrock is to be affected, it is also recommended that a palaeontologist be employed to investigate the paleontological value of the bedrock.





Site Register

Heritage sites Identified within the Study Area

Site CAD 001

GPS Coordinates

26° 37' 50" S 30° 04' 36" E



A small graveyard is located at this site. It contains at least five marked graves. The graves seem to be of western origin.

References Cited




- Arts and Culture Task Group, (1995), Draft report for the Ministry of Arts, Culture, Science and Technology. *Pretoria: ACTAG.*
- Bewsher, P K, & De Jong, R C, (1997), Ecotourism and cultural resource management. Document prepared for the SA Wildlife College. Pretoria: Centre for Ecotourism.
- Canadian Parks Service, (1989). Proposed policy.
- Cultural Institutions Act, No 119 of 1998.
- De Jong, R.C., (1992). Draft policy guidelines for cultural resource management in nature conservation and forestry areas in South Africa. Pretoria: National Cultural History Museum (unpublished)
- De Jong, R.C., (2011). Heritage Impact Assessment Revision 2 in Connection with Amendments to the Middelburg Water Reclamation Project, Steve Tswete Local Municipality, Mpumalanga. Unpublished HIA report.
- Department of Arts, Culture, Science and Technology, (1996). White Paper on Arts, Culture and Heritage. Pretoria: SA Communication Service.
- DEAT, (1996). White Paper on the Development and Promotion of Tourism in South Africa. Pretoria: The Department.
- DEAT, (1998). A national strategy for Integrated Environmental Management in South Africa. Discussion document. Pretoria: The Department.
- DEAT, (1998). White Paper on environmental management policy for South Africa. Government Gazette, Vol 395, No 18894, 15 May 1998.
- Department of Public Works, (1998), White Paper 1997. Public Works towards the 21st century. Government Gazette, Vol 391, No 18616, 14 January 1998.
- Entries on towns in the *Standard Encyclopedia of Southern Africa*, published by Nasou, 1970-1976 (11 volumes).
- Eskom Heritage website
- Files in Gauteng Office of SAHRA, Northwards, Parktown, Johannesburg
- Galla, A, (1996), Shifting the paradigm. A plan to diversify heritage practice in South Africa. Cape Town: South African Museums Association.
- Gauteng Department of Economic Affairs and Finance, (1997). Gauteng Tourism White Paper. Johannesburg: The Department.
- Hall, C.M, & McArthur, S. (eds), (1996). Heritage management in Australia and New Zealand. Draft publication.
- Harrison, R, (1994). Manual of heritage management. Oxford: Butterworth Heinemann.
- Jote, K, (1994). International legal protection of cultural heritage. Stockholm: Juristförlaget.
- Mason, R. (1986). Origins of Black People of Johannesburg and the Southern Western Central Transvaal AD350-1880. Occasional Paper No. 16 of the Archaeological Research Unit.
- Musa, (1994). Museums for South Africa: Intersectoral investigation for national policy. Pretoria: MUSA Secretariat.
- National Heritage Council Act, No 11 of 1999.
- National Heritage Resources Act, No 25 of 1999.
- National Research Foundation, Nexus database of current and completed research projects



03/12/2011

- Republic of South Africa, (1996). Constitution of the Republic of South Africa, Act 108 of 1996. Government Gazette, Vol 378, No 17678, 18 December 1996.
- Ross, M. (1996). Planning and the heritage. Policy and procedures. Second edition. London:E &FN Spon.
- SAHRA website http://www.sahra.org.za
- UNESCO, (1983). Conventions and recommendations concerning the protection of the cultural heritage. Paris: UNESCO.
- US National Parks Service, (1988). Management Policies.





Methodology Inventory



Inventory studies involve the in-field survey and recording of archaeological resources within a proposed development area. The nature and scope of this type of study is defined primarily by the results of the overview study. In the case of site-specific developments, direct implementation of an inventory study may preclude the need for an overview.

There are a number of different methodological approaches to conducting inventory studies. Therefore, the proponent, in collaboration with the archaeological consultant, must develop an inventory plan for review and approval by the SAHRA prior to implementation (*Dincause, Dena F., H. Martin Wobst, Robert J. Hasenstab and David M. Lacy 1984*).

Site Surveying

Site surveying is the process by which archaeological sites are located and identified on the ground. Archaeological site surveys often involve both surface inspection and subsurface testing. For the purposes of heritage investigations, *archaeological sites* refer to any site with heritage potential (i.e. historic sites, cultural sites, rock art sites etc.).

A systematic surface inspection involves a foot traverse along pre-defined linear transects which are spaced at systematic intervals across the survey area. This approach is designed to achieve representative area coverage. Alternatively, an archaeological site survey may involve a non-systematic or random walk across the survey area. Subsurface testing is an integral part of archaeological site survey. The purpose of subsurface testing, commonly called "shovel testing", is to:

- (a) assist in the location of archaeological sites which are buried or obscured from the surveyor's view, and
- (b) help determine the horizontal and vertical dimensions and internal structure of a site.

In this respect, subsurface testing should not be confused with evaluative testing, which is a considerably more intensive method of assessing site significance (*King, Thomas F., 1978*).

Once a site is located, subsurface testing is conducted to record horizontal extent, depth of the cultural matrix, and degree of internal stratification. Because subsurface testing, like any form of site excavation, is destructive it should be conducted only when necessary and in moderation.

Subsurface testing is usually accomplished by shovel, although augers and core samplers are also used where conditions are suitable. Shovel test units averaging 40 square cm are generally appropriate, and are excavated to a sterile stratum (i.e. C Horizon, alluvial till, etc.).

Depending on the site survey strategy, subsurface testing is conducted systematically or randomly across the survey area. Other considerations such as test unit location, frequency, depth and interval spacing will also depend on the survey design as well as various biophysical factors. (*Lightfoot, Keng G. 1989*).

Survey Sampling

Site survey involves the complete or partial inspection of a proposed project area for the purpose of locating archaeological or other heritage sites. Since there are many possible approaches to field survey, it is important to consider the biophysical conditions and archaeological site potential of the survey area in designing the survey strategy.

Ideally, the archaeological site inventory should be based on intensive survey of every portion of the impact area, as maximum area coverage will provide the most comprehensive understanding of archaeological and other heritage resource density and distribution. However, in many cases the size of the project area may render a complete survey impractical because of time and cost considerations.

In some situations it may be practical to intensively survey only a sample of the entire project area. Sample selection is approached systematically, based on accepted statistical sampling procedures, or judgementally, relying primarily on subjective criteria (*Butler, W., 1984*).

Systematic Survey Sampling

A systematic sample survey is designed to locate a representative sample of archaeological or heritage resources within the project area. A statistically valid sample will allow



predictions to be made regarding total resource density, distribution and variability. In systematic sample surveys it may be necessary to exempt certain areas from intensive inspection owing to excessive slope, water bodies, landslides, land ownership, land use or other factors. These areas must be explicitly defined. Areas characterized by an absence of road access or dense vegetation should not be exempted. (Dunnel, R.C., Dancey W.S. 1983).

Judgemental Survey Sampling

Under certain circumstances, it is appropriate to survey a sample of the project area based entirely on professional judgement regarding the location of sites. Only those areas which can reasonably be expected to contain archaeological or heritage sites are surveyed.

However, a sufficient understanding of the cultural and biophysical factors which influenced or accounted for the distribution of these sites over the landscape is essential. Careful consideration must be given to ethnographic patterns of settlement, land use and resource exploitation; the kinds and distribution of aboriginal food sources; and restrictions on site location imposed by physical terrain, climatic regimes, soil chemistry or other factors. A judgemental sample survey is not desirable if statistically valid estimates of total heritage resource density and variability are required (*McManamon F.P. 1984*).

Assessment

Assessment studies are only required where conflicts have been identified between heritage resources and a proposed development. These studies require an evaluation of the heritage resource to be impacted, as well as an assessment of project impacts. The purpose of the assessment is to provide recommendations as to the most appropriate manner in which the resource may be managed in light of the identified impacts. Management options may include alteration of proposed development plans to avoid resource impact, mitigative studies directed at retrieving resource values prior to impact, or compensation for the unavoidable loss of resource values.

It is especially important to utilize specialists at this stage of assessment. The evaluation of any archaeological resource should be performed by professionally qualified individuals.

Site Evaluation

Techniques utilized in evaluating the significance of a heritage site include systematic surface collecting and evaluative testing. Systematic surface collection is employed wherever archaeological remains are evident on the ground surface. However, where these sites contain buried deposits, some degree of evaluative testing is also required.

Systematic surface collection from archaeological sites should be limited, insofar as possible, to a representative sample of materials. Unless a site is exceptionally small and limited to the surface, no attempt should be made at this stage to collect all or even a major portion of the materials. Intensive surface collecting should be reserved for full scale data recovery if mitigative studies are required.

Site significance is determined following an analysis of the surface collected and/or excavated materials (*Miller, C.L. II, 1989*).

Significance Criteria

There are several kinds of significance, including scientific, public, ethnic, historic and economic, that need to be taken into account when evaluating heritage resources. For any site, explicit criteria are used to measure these values. Checklists of criteria for evaluating pre-contact and post-contact archaeological sites are provided in Appendix B and Appendix C. These checklists are not intended to be exhaustive or inflexible. Innovative approaches to site evaluation which emphasize quantitative analysis and objectivity are encouraged. The process used to derive a measure of relative site significance must be rigorously documented, particularly the system for ranking or weighting various evaluated criteria.

Site integrity, or the degree to which a heritage site has been impaired or disturbed as a result of past land alteration, is an important consideration in evaluating site significance. In this regard, it is important to recognize that although an archaeological site has been disturbed, it may still contain important scientific information.



Heritage resources may be of scientific value in two respects. The potential to yield information which, if properly recovered, will enhance understanding of Southern African human history is one appropriate measure of scientific significance. In this respect, archaeological sites should be evaluated in terms of their potential to resolve current archaeological research problems. Scientific significance also refers to the potential for relevant contributions to other academic disciplines or to industry.

Public significance refers to the potential a site has for enhancing the public's understanding and appreciation of the past. The interpretive, educational and recreational potential of a site are valid indications of public value. Public significance criteria such as ease of access, land ownership, or scenic setting are often external to the site itself. The relevance of heritage resource data to private industry may also be interpreted as a particular kind of public significance.

Ethnic significance applies to heritage sites which have value to an ethnically distinct community or group of people. Determining the ethnic significance of an archaeological site may require consultation with persons having special knowledge of a particular site. It is essential that ethnic significance be assessed by someone properly trained in obtaining and evaluating such data.

Historic archaeological sites may relate to individuals or events that made an important, lasting contribution to the development of a particular locality or the province. Historically important sites also reflect or commemorate the historic socioeconomic character of an area. Sites having high historical value will also usually have high public value.

The economic or monetary value of a heritage site, where calculable, is also an important indication of significance. In some cases, it may be possible to project monetary benefits derived from the public's use of a heritage site as an educational or recreational facility. This may be accomplished by employing established economic evaluation methods; most of which have been developed for valuating outdoor recreation. The objective is to determine the willingness of users, including local residents and tourists, to pay for the experiences or services the site provides even though no payment is presently being made. Calculation of user benefits will normally require some study of the visitor population (*Smith*, *L.D.* 1977).

Assessing Impacts

A heritage resource impact may be broadly defined as the net change between the integrity of a heritage site with and without the proposed development. This change may be either beneficial or adverse.

Beneficial impacts occur wherever a proposed development actively protects, preserves or enhances a heritage resource. For example, development may have a beneficial effect by preventing or lessening natural site erosion. Similarly, an action may serve to preserve a site for future investigation by covering it with a protective layer of fill. In other cases, the public or economic significance of an archaeological site may be enhanced by actions which facilitate non-destructive public use. Although beneficial impacts are unlikely to occur frequently, they should be included in the assessment.

More commonly, the effects of a project on heritage sites are of an adverse nature. Adverse impacts occur under conditions that include:

- (a) destruction or alteration of all or part of a heritage site;
- (b) isolation of a site from its natural setting; and
- (c) introduction of physical, chemical or visual elements that are out-of-character with the heritage resource and its setting.

Adverse effects can be more specifically defined as direct or indirect impacts. Direct impacts are the immediately demonstrable effects of a project which can be attributed to particular land modifying actions. They are directly caused by a project or its ancillary facilities and occur at the same time and place. The immediate consequences of a project action, such as slope failure following reservoir inundation, are also considered direct impacts.

Indirect impacts result from activities other than actual project actions. Nevertheless, they are clearly induced by a project and would not occur without it. For example, project development may induce changes in land use or population density, such as increased urban and recreational development, which may indirectly impact upon heritage sites. Increased vandalism of heritage sites, resulting from improved or newly introduced access, is also considered an indirect impact. Indirect impacts are much more difficult to assess and quantify than impacts of a direct nature.



Once all project related impacts are identified, it is necessary to determine their individual level-of-effect on heritage resources. This assessment is aimed at determining the extent or degree to which future opportunities for scientific research, preservation, or public appreciation are foreclosed or otherwise adversely affected by a proposed action. Therefore, the assessment provides a reasonable indication of the relative significance or importance of a particular impact. Normally, the assessment should follow site evaluation since it is important to know what heritage values may be adversely affected.

The assessment should include careful consideration of the following level-of-effect indicators, which are defined in Appendix D:

- magnitude
- severity
- duration
- range
- frequency
- diversity
- · cumulative effect
- rate of change

The level-of-effect assessment should be conducted and reported in a quantitative and objective fashion. The methodological approach, particularly the system of ranking level-of-effect indicators, must be rigorously documented and recommendations should be made with respect to managing uncertainties in the assessment. (*Zubrow, Ezra B.A., 1984*).

The study area was surveyed using standard archaeological surveying methods. The area was surveyed using directional parameters supplied by the GPS and surveyed by foot. This technique has proven to result in the maximum coverage of an area. This action is defined as:

'an archaeologist being present in the course of the carrying-out of the development works (which may include conservation works), so as to identify and protect archaeological deposits, features or objects which may be uncovered or otherwise affected by the works' (DAHGI 1999a, 28).

Standard archaeological documentation formats were employed in the description of sites. Using standard site documentation forms as comparable medium, it enabled the surveyors to evaluate the relative importance of sites found. Furthermore GPS (Global Positioning System) readings of all finds and sites were taken. This information was then plotted using a *Garmin Colorado* GPS (WGS 84- datum).

Indicators such as surface finds, plant growth anomalies, local information and topography were used in identifying sites of possible archaeological importance. Test probes were done at intervals to determine sub-surface occurrence of archaeological material. The importance of sites was assessed by comparisons with published information as well as comparative collections.

Test excavation is that form of archaeological excavation where the purpose is to establish the nature and extent of archaeological deposits and features present in a location which it is proposed to develop (though not normally to fully investigate those deposits or features) and allow an assessment to be made of the archaeological impact of the proposed development. It may also be referred to as archaeological testing' (DAHGI 1999a, 27).

'Test excavation should not be confused with, or referred to as, archaeological assessment which is the overall process of assessing the archaeological impact of development. Test excavation is one of the techniques in carrying out archaeological assessment which may also include, as appropriate, documentary research, field walking, examination of upstanding or visible features or structures, examination of aerial photographs, satellite or other remote sensing imagery, geophysical survey, and topographical assessment' (DAHGI 1999b, 18).



Scientific Significance

(a) Does the site contain evidence which may substantively enhance understanding of culture history, culture process, and other aspects of local and regional prehistory?

internal stratification and depth

chronologically sensitive cultural items

materials for absolute dating

association with ancient landforms

quantity and variety of tool type

distinct intra-site activity areas

tool types indicative of specific socio-economic or religious activity

cultural features such as burials, dwellings, hearths, etc.

diagnostic faunal and floral remains

exotic cultural items and materials

uniqueness or representativeness of the site

integrity of the site

(b) Does the site contain evidence which may be used for experimentation aimed at improving archaeological methods and techniques?

monitoring impacts from artificial or natural agents

site preservation or conservation experiments

data recovery experiments

sampling experiments

intra-site spatial analysis

(c) Does the site contain evidence which can make important contributions to paleoenvironmental studies?

topographical, geomorphological context

depositional character

diagnostic faunal, floral data

(d) Does the site contain evidence which can contribute to other scientific disciplines such as hydrology, geomorphology, pedology, meteorology, zoology, botany, forensic medicine, and environmental hazards research, or to industry including forestry and commercial fisheries?

Public Significance

(a) Does the site have potential for public use in an interpretive, educational or recreational capacity?

integrity of the site

technical and economic feasibility of restoration and development for public use

visibility of cultural features and their ability to be easily interpreted

accessibility to the public



opportunities for protection against vandalism representativeness and uniqueness of the site aesthetics of the local setting proximity to established recreation areas present and potential land use land ownership and administration legal and jurisdictional status local community attitude toward development

(b) Does the site receive visitation or use by tourists, local residents or school groups?

Ethnic Significance

(a) Does the site presently have traditional, social or religious importance to a particular group or community?

ethnographic or ethno-historic reference documented local community recognition or, and concern for, the site

Economic Significance

(a) What value of user-benefits may be placed on the site?

visitors' willingness-to-pay

visitors' travel costs

Scientific Significance

- (a) Does the site contain evidence which may substantively enhance understanding of historic patterns of settlement and land use in a particular locality, regional or larger area?
- (b) Does the site contain evidence which can make important contributions to other scientific disciplines or industry?

Historic Significance

- (a) Is the site associated with the early exploration, settlement, land use, or other aspect of southern Africa's cultural development?
- (b) Is the site associated with the life or activities of a particular historic figure, group, organization, or institution that has made a significant contribution to, or impact on, the community, province or nation?
- (c) Is the site associated with a particular historic event whether cultural, economic, military, religious, social or political that has made a significant contribution to, or impact on, the community, province or nation?
- (d) Is the site associated with a traditional recurring event in the history of the community, province, or nation, such as an annual celebration?

Public Significance



(a) Does the site have potential for public use in an interpretive, educational or recreational capacity?

visibility and accessibility to the public

ability of the site to be easily interpreted

opportunities for protection against vandalism

economic and engineering feasibility of reconstruction, restoration and maintenance

representativeness and uniqueness of the site

proximity to established recreation areas

compatibility with surrounding zoning regulations or land use

land ownership and administration

local community attitude toward site preservation, development or destruction

present use of site

(b) Does the site receive visitation or use by tourists, local residents or school groups?

Ethnic Significance

(a) Does the site presently have traditional, social or religious importance to a particular group or community?

Economic Significance

(a) What value of user-benefits may be placed on the site?

visitors' willingness-to-pay visitors' travel costs Integrity and Condition

- (a) Does the site occupy its original location?
- (b) Has the site undergone structural alterations? If so, to what degree has the site maintained its original structure?
- (c) Does the original site retain most of its original materials?
- (d) Has the site been disturbed by either natural or artificial means?

Other

- (a) Is the site a commonly acknowledged landmark?
- (b) Does, or could, the site contribute to a sense of continuity or identity either alone or in conjunction with similar sites in the vicinity?
- (c) Is the site a good typical example of an early structure or device commonly used for a specific purpose throughout an area or period of time?
- (d) Is the site representative of a particular architectural style or pattern?

Indicators of Impact Severity

Magnitude

The amount of physical alteration or destruction which can be expected. The resultant loss of heritage value is measured either in amount or degree of disturbance.



Severity

The irreversibility of an impact. Adverse impacts which result in a totally irreversible and irretrievable loss of heritage value are of the highest severity.

Duration

The length of time an adverse impact persists. Impacts may have short-term or temporary effects, or conversely, more persistent, long-term effects on heritage sites.

Range

The spatial distribution, whether widespread or site-specific, of an adverse impact.

Frequency

The number of times an impact can be expected. For example, an adverse impact of variable magnitude and severity may occur only once. An impact such as that resulting from cultivation may be of recurring or on-going nature.

Diversity

The number of different kinds of project-related actions expected to affect a heritage site.

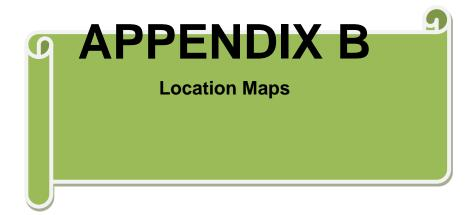
Cumulative Effect

A progressive alteration or destruction of a site owing to the repetitive nature of one or more impacts.

Rate of Change

The rate at which an impact will effectively alter the integrity or physical condition of a heritage site. Although an important level-of-effect indicator, it is often difficult to estimate. Rate of change is normally assessed during or following project construction.

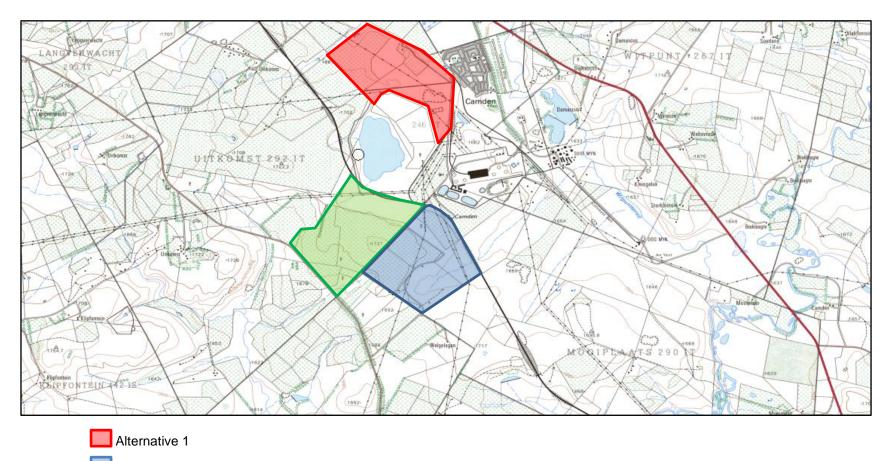






Location Map for the Camden Ash Disposal Expansion Project HIA

1:50 000 Map Reference 2930 CD



Alternative 2

Alternative 3



Aerial Photograph of Study Areas (Google Earth)





Location of Site CAD 001

