ROMANSRIVIER (ESKOM) POWERLINE ROUTE: Baseline assessment of mammals, amphibians and reptiles

Report compiled for: SRK Consulting

<u>Client</u>: Eskom

Report compiled by: Marius Burger, trading as Sungazer, 6 Putter Street, Lakeside 7945

Phone: 083-2317452; Email: sungazer@iafrica.com

FINAL DRAFT – September 2017

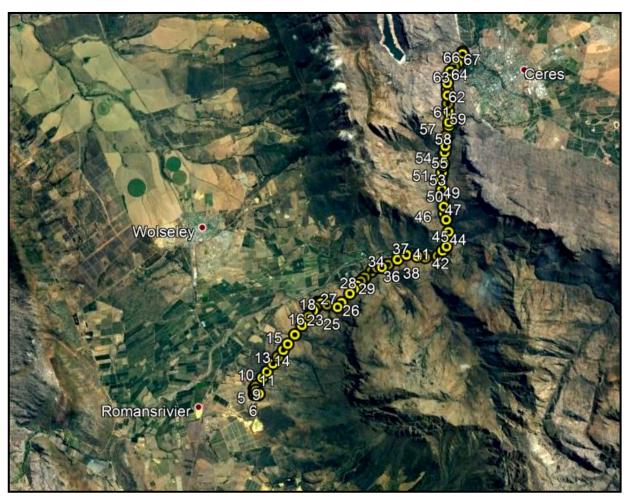


Figure 1: The proposed route for the Romansrivier powerline, with the black-centred yellow circles (1-67) indicating the pylon positions.

DECLARATION OF INDEPENDENCE

I hereby declare that I have no conflicts of interest related to the work of this report. Specifically, I declare that I have no personal financial interests in the property and/or development being assessed in this report, and that I have no personal or financial connections to the relevant property owners, developers, planners, financiers or consultants of the development. I declare that the opinions expressed in this report are my own and a true reflection of my professional expertise.

CV OF SPECIALIST CONSULTANT (abridged)

Mr **Marius Burger** holds a National Diploma in Nature Conservation with Cape Technicon, and worked as a research assistant with Eastern Cape Nature Conservation (1987-1997). Subsequently he took up employment with the Animal Demography Unit (ADU, University of Cape Town) as National Coordinator of the Southern African Frog Atlas Project (1997-2003) and as Project Herpetologist of the Southern African Reptile Conservation Assessment (2005-2009). Burger's EIA activities as a faunal specialist started in 1996, and since then he has participated in about 85 different projects in collaboration with a variety of EIA consultancies. In 1998, he established a sole-proprietor business *Sungazer*. His achievements as a faunal specialist are summarised below:

- Research collaborator with FLORA FAUNA & MAN, Ecological Services Ltd.: 2011 present.
- Research Collaborator with the Smithsonian Institute: 2002 2004.
- Research Collaborator with the South African Museum: 2000 2002.
- Member of IUCN SSC Snake and Lizard Red List Authority 2017-2020: 2017 present.
- Member of South African Frog Re-assessment Group (SA-FRoG): 2013 present.
- Extraordinary Lecturer with the Unit for Environmental Sciences and Management, North-West University: 2015 present.
- Country liaison for the journal Amphibian and Reptile Conservation: 2000 2004.
- Chairman of the Port Elizabeth Herpetological Club: 1992 1996.
- Compiled about 100 specialist and EIA reports for various consultancies.
- Published about 105 scientific, semi-scientific and popular articles, and authored/edited three books and 34 chapters/accounts in books.
- Presented 41 papers/posters at national/international symposia.
- Directed/presented in about 100 natural history television documentaries for *National Geographic, BBC World, SABC, Kyknet* and others.



M. Burger – trading as Sungazer – September 2017

CONTENTS

1	SUN	1MARY	3		
1	INTI	RODCUCTION AND TERMS OF REFERENCE	6		
2	STU	DY APPROACH	6		
	2.1	Site survey	6		
	2.2	Distributional data sources	6		
	2.3	Faunal importance assessments (FIA)	6		
3	RES	ULTS AND DISCUSSION	8		
	3.1	Habitat description	8		
	3.2	Mammals1	.0		
	3.3	Amphibians1	.1		
	3.4	Reptiles1	.2		
	3.5	Geometric Tortoise considerations1	.3		
	3.6	Faunal impacts and general recommendations1	.5		
4	REF	ERENCES1	DACH 6 ey 6 ional data sources 6 nportance assessments (FIA) 6 DISCUSSION 8 description 8 ls 10 ans 10 ic Tortoise considerations 13 npacts and general recommendations 17		
5	APP	ENDIX 1: Species checklists1	.8		

Abbreviations

ADU	Animal Demography Unit
CR	Critically Endangered
EN	Endangered
FIA	Faunal importance assessment
IUCN	International Union for Conservation of Nature
LC	Least Concern
NE	Not Evaluated
NT	Near Threatened
SA	South Africa, Lesotho and Swaziland
SCC	Species of conservation concern
VU	Vulnerable

WC Western Cape

1 SUMMARY

Introduction: A baseline study was conducted for the mammal, amphibian and reptile faunas of the proposed Romansrivier powerline route. The main aims were to assess the area in terms of the local species richness of these various faunal groups, to highlight species of conservation concern (SCC), to highlight environmental issues relevant to this project, and to provide management and mitigation guidelines accordingly. A one-day site visit was conducted during August 2017. Various data sources were consulted to gain insight on the faunal assemblages that may potentially occur in the general region. A faunal impact assessment (FIA) score was calculated for each of the three faunal groups, to obtain an approximate impression of the site's importance for each respective group at regional (Witzenberg Municipality) and national (South African; SA) scales.

MAMMALS

The potential mammal species richness total along the proposed powerline route and immediate regions may be as much as 61, but more realistically only about 40 (or less). Of these, the following are SCC:

- **Leopard**: Regionally listed as Vulnerable. The disturbance impact during the construction and operational phases is likely to be insignificant for this large predator.
- White-tailed Mouse: Regionally listed as Vulnerable. This species may potentially occur in this area, but the habitat is generally unfavourable. The type of impacts associated with the construction and operational phases of a powerline along this route are generally of low significance to small rodents.
- **Spectacled Dormouse**: Regionally listed as Near Threatened. It is a rock-dwelling species, occurring in mountainous terrain along the proposed route. The type of impacts associated with the construction and operational phases of a powerline along this route are generally of low significance to small rodents.
- African Clawless Otter: Globally listed as NT, but regionally (SA) considered to be of LC. Construction of new vehicle bridges may cause temporary disturbances for some otter individuals, but the overall impact is deemed to be low to neutral.
- **Honey Badger**: Regionally listed as Near Threatened. The projected impacts of the proposed powerline are of low significance for this species, both in terms of habitat transformation and disturbances during the construction and operational phases.
- African Striped Weasel: Regionally listed as Near Threatened. The projected impacts of the proposed powerline are of low significance for this species, both in terms of habitat transformation and disturbances during the construction and operational phases.
- **Grey Rhebok**: Globally listed as Near Threatened. The overall impacts in terms of disturbance and habitat transformation during the construction and operational phases are deemed insignificant for this species.

Although several mammal SCC occur in the general area, none are likely to be impacted to any significant degree by the construction and maintenance of the proposed powerline. The FIA rating for mammals in the context of this powerline route is MODERATE at regional and LOW to MODERATE at national scales. From a mammal perspective there is thus no significant cause for concern in respect of the proposed powerline project.

AMHIBIANS

The potential amphibian species richness total along the proposed powerline route and immediate regions may be as much as 15, but more realistically only about eight species. Of these, the following are SCC:

- **Cape Rain Frog**: Globally listed as Near Threatened. Although the species occurs nearby to the west, it is unlikely to occur within this route due to a lack of suitable habitat.
- **Cape Caco**: Globally listed as Near Threatened. Although the species occurs nearby to the west, it is unlikely to occur within this route due to a lack of suitable habitat.

Zero amphibian SCC are likely to occur within the area of the proposed powerline route. The FIA rating for amphibians in the context of the powerline route is MODERATE at regional and LOW to MODERATE at national scales. From an amphibian perspective there is thus no significant cause for concern in respect of the proposed powerline.

REPTILES

Potential reptile species richness may be as much as 54, but more realistically only about 45 species. Of these, the following are SCC:

- **Geometric Tortoise**: Globally listed as Critically Endangered. This species has a patchy distribution, and a few scattered records are known from the general region on the western (Romansrivier) side of the proposed powerline route. Only the western-most section of the propose powerline route may potentially be inhabited by a few Geometric Tortoise individuals, but more probably none are likely to be present there.
- **Oelofsen's Girdled Lizard**: Globally listed as Near Threatened. Known from the general region to the west, but unlikely to occur along the proposed powerline route.

Zero reptile SCC are likely to occur within the area of the proposed Romansrivier powerline route. However, as a precautionary approach, consideration must be given for the event that Geometric Tortoises may indeed be present in some of the remnant renosterveld patches. The FIA for reptiles in the context of the powerline route is MODERATE at regional and LOW to MODERATE at national scales. From a reptile perspective there is thus no significant cause for concern in respect of the proposed powerline, other than to limit habitat loss in the western-most sections.

GEOMETRIC TORTOISES

A critically Endangered species that have experienced a significant population decline (i.e. >90% in 100 years) as a result of large-scale anthropogenic land transformation. Extensive habitat fragmentation has aggravated this situation, and most of the remaining population is currently scattered as isolated subpopulations with little genetic flow. It is a habitat specialist, restricted to the Fynbos Biome of the south-western Cape, predominantly in the Renosterveld Bioregion. In the case of the proposed Romansrivier powerline project, the relevant two vegetation types are Breede Shale Fynbos and Breede Alluvium Fynbos. Although some of the Breede Shale Fynbos sections on the flatter western-most regions appears to be at least partially suited for Geometric Tortoises, it is however not optimal habitat

for this species. The likelihood of tortoises inhabiting any of these sections are probably <30%, and probably in very low numbers if any occur at all.

FAUNAL IMPACTS AND IMPACT RECOMMENDATIONS

- Reduction of faunal abundance due to habitat loss (including transformation and fragmentation of natural habitat): Due to the general lack of SCC, the reduction of faunal abundance as a result of natural habitat loss, transformation and fragmentation associated with this particular project is deemed to be of *Low* significance without and with mitigation.
- **Reduction of faunal abundance due to disturbances:** Due to the general lack of SCC and the temporary nature of the disturbance, this impact is deemed to be *Insignificant*.
- Faunal mortalities by vehicular traffic: Due to the general lack of SCC and the very low volumes of slow-moving traffic, this impact is deemed to be *Insignificant*.

The following mitigation measures are relevant to faunal and general terrestrial ecology components:

- Apply site-specific mitigation specified in the EMP.
- Apply a strict no-fire on site policy, with a protocol in place to control/extinguish veld fires should any accidently break out during the construction phase.
- Apply a strict no-poaching on site policy.
- Appoint an ECO to monitor construction activities and compliance with the EMP.
- Locate site camps in transformed areas.
- Limit the footprint area of the construction activity to what is absolutely essential.
- Define all areas outside of the planned project and construction footprint as no-go areas.
- Demarcate no-go areas.
- Restrict access to no-go areas by construction personal.
- Avoid the piling of excavated rock on natural vegetation.
- Restrict the movement of construction vehicles to new and existing access roads only.

A search and rescue initiative for faunal SCC is not a specific requirement prior to the construction phase. However, in the unlikely event that Geometric Tortoise specimens (live or dead) are coincidently encountered on site during the construction phase, the ECO should report this finding to herpetologists at CapeNature.

1 INTRODCUCTION AND TERMS OF REFERENCE

The following report is a baseline assessment of mammals, amphibians and reptiles in relation to the proposed Romansrivier powerline route. Details of the project are outlined in several of the *SRK Consulting* reports, but in summary it constitutes the construction of a double circuit powerline between Romansrivier and Ceres substations along a route of about 15 km (see Figure 1). The overall aim of this faunal baseline report is to highlight faunal Species of Conservation Concern (SCC), and to provide guidelines for the management and impact mitigation of such species. More specifically, conservation considerations for the Geometric Tortoise (Critically Endangered) are discussed. The terms of reference for this study are:

- Consolidate the relevant literature, data sources and specialists' reports to gain a general impression of the faunal assemblages that are likely to occur in this area (including checklists of each of the three faunal groups).
- Highlight the faunal SCC, and elaborate on their respective environmental requirements and the potential impacts relating to this project.
- Provide management measures to prevent/mitigate impacts on these species during construction and afterwards.

2 STUDY APPROACH

2.1 Site survey

A one-day site survey was conducted on 27 August 2017, to obtain a general impression of the habitat diversity and quality of the proposed Romansrivier powerline route. This is useful for compiling checklists of the faunal species that are likely to occur in the general region.

2.2 Distributional data sources

Other than the short site visit, this report was primarily compiled as a desktop study. The assessment drew from relevant literature and database sources, and from data/information supplied by an expert on Geometric Tortoise conservation:

- Animal Demography Unit (ADU) Virtual Museum: <u>http://vmus.adu.org.za/</u>
- Dr Margaretha D. Hofmeyr: Biodiversity and Conservation Biology, University of the Western Cape.

2.3 Faunal importance assessments (FIA)

The purpose of assessing the faunal importance of the site for each of the three vertebrate faunal groups, i.e. mammals, amphibians and reptiles, is to obtain an approximate impression of the site's value for each of the faunal groups at regional (Witzenberg Municipality) and national (South African; SA) scales. This assessment incorporates a variety of components, i.e. the presence/absence of threatened species, the levels of conservation status of the threatened species, overall species richness, levels of endemism, ecological functioning potential of the site, the size and habitat quality of the site, habitat heterogeneity or homogeneity, and the site's value as an ecological corridor, a green zone, or source or sink for genetic exchange in respect of peripheral natural areas. The IUCN Red List of threatened species (IUCN 2017), together with the respective SA assessments of the three faunal groups, i.e. mammals (Child et al. 2016), reptiles (Bates et al. 2014) and amphibians (Minter et al. 2004; Measey 2011), served

as the sources for the conservation status for fauna of the proposed Romansrivier powerline route. The following criteria were used to determine the relative importance of this route in respect of these faunal groups, in the context of the Witzenberg Municipality (regional) and SA (national). A score of one point is given for each YES answer, excepting for Red List species where as many as two points can be awarded. A score of 0.5 is awarded if the answer is disputably YES or NO for questions 1 to 5. A score of 0.25, 0.5, 0.75 or 1 may be awarded for questions 6 to 12, depending on the subjective assessments of these questions. Thus a maximum possible score is 12 points.

- Score total 0 4 = LOW at regional and national scales.
- Score total 4.25 8 = MODERATE at regional and LOW to MODERATE at national scale.
- Score total 8.25 12 = HIGH at regional and MODERATE to HIGH at national scale.

Questions:

- Are any threatened (Red List) species known to occur within the proposed Romansrivier powerline route? For the purpose of this evaluation, threatened species constitute those listed as *Critically Endangered* (2 points), *Endangered* (1.5 points), *Vulnerable* (1 point) and *Near Threatened* (0.5). If several threatened species are present, only the most threatened status of them all is applicable, thus a maximum of 2 points can be scored in this section. Note also that if a score is of YES (1) is made here, then no score can be presented in the next category (i.e. potential occurrence of threatened species). Thus the maximum total possible score for a particular faunal evaluation is 12.
- 2. If not, are any threatened species likely to occur within the proposed Romansrivier powerline route?
- 3. Are any localised (Witzenberg Municipality) endemics known or likely to occur within the proposed Romansrivier powerline route?
- 4. Are any provincial (WC) endemics known or likely to occur within the proposed Romansrivier powerline route?
- 5. Are any national (SA) endemics known or likely to occur within the proposed Romansrivier powerline route?
- 6. Is the site likely to support high species richness relative to the Witzenberg Municipality?
- 7. Are the existing faunal communities thought to be of importance in respect of the local ecological functioning of systems within the proposed Romansrivier powerline route?
- 8. Is the total extent of the proposed Romansrivier powerline route large enough to support the existing faunal communities in the long-term?
- 9. Is the habitat quality of the proposed Romansrivier powerline route such that it is suitable for the long-term support of faunal communities?
- 10. Does the proposed Romansrivier powerline route have great habitat heterogeneity that would favour overall high species richness?
- 11. Is the proposed Romansrivier powerline route important in respect of peripheral natural areas, either as an ecological corridor or a significant suburban green zone?
- 12. Is the proposed Romansrivier powerline route important in respect of peripheral natural areas as a source or sink for genetic exchange?

3 RESULTS AND DISCUSSION

3.1 Habitat description

A brief summary of habitat diversity of the proposed Romansrivier powerline route is provided here, in reference to the faunal communities that are likely to occur in this region. Refer to the botanical report (Emms 2017) for a vegetation map and a conservation planning map with details of Protected Areas, Critical Biodiversity Areas and Ecological Support Areas. Most of this vegetation is relatively pristine in the mountainous regions, but much of the flatter terrain have been transformed by agricultural activities. Six vegetation types occur in the study area: (1) Winterhoek Sandstone Fynbos, (2) Ceres Shale Renosterveld, (3) North Hex Sandstone Fynbos, (4) Breede Shale Fynbos, (5) Breede Alluvium Fynbos, and (6) Northern Inland Shale Band Vegetation. Two of these are threatened vegetation types, i.e. Breede Alluvium Fynbos (Endangered) and Ceres Shale Renosterveld (Vulnerable). Generalist faunal species (e.g. Chacma Baboons) may frequent most or all of these vegetation types, whereas some of the specialist faunal species (e.g. Geometric Tortoise) would be restricted to one or two specific vegetation type.

In addition to vegetation type, faunal assemblages are also influenced by substrate type and various other physical features. The most prominent of these are summarised below:

- Hard compacted substrates vs soft sandy substrates: A range of substrate types are present within the proposed powerline route. Fossorial species like legless skinks, golden moles and mole rats favour soft substrates over hard compacted substrates.
- Flat terrain vs moderate to steep slopes: Certain species (e.g. Leopard and Chacma Baboons) regularly move between flat and sloped terrain, whereas some like the Geometric Tortoise never occur on moderate to steep-sloped terrain.
- **Rocky terrain:** Several species have a close association with rocky terrain, e.g. Klipspringer, Hewitt's Red Rock Hare and various rupicolous lizard species like some agamid, cordylid and gekkonid lizards.
- Watercourses (streams and rivers): A small subset of the amphibians occurring in the area are associated with streams or rivers, e.g. Cape River Frog and Cape Ghost Frog. A few mammal species, e.g. African Clawless Otter and Water Mongoose, also frequent water courses.
- Seepage areas: Certain terrestrial breeding frogs (e.g. moss frogs) are associated with seepage areas in mountainous terrain.
- Artificial dams: A few artificial dams (e.g. near pylons 11 and 25) are present along the proposed powerline route, and these are typically inhabited or visited by common generalist species like the South African Helmeted Terrapin, Common Platanna and Water Mongoose.

From west (Romansrivier) to east (Ceres), the proposed powerline route transects a variety of habitat types which can briefly be summarised as follow:

- Altitude ranges from about 330 to 450 m along the route, with some of the adjacent peaks near Ceres reaching 1200⁺ m.
- The western-most section is mostly flattish terrain, changing into slight to moderate slopes along the way and culminating in some steep mountainous sections with rocky terrain (Figure 5) towards Ceres.
- The western half of the proposed route has some artificial dams, whereas the latter half is characterised by prominent watercourses (Figures 6 and 7), e.g. Dwars and Breede rivers.



Figure 2: Relatively young (recently burnt) Breede Figure 3: Breede Alluvium Fynbos near pylon 10. Shale Fynbos near pylon 3.





Figure 4: Recently burnt Breede Shale Fynbos on a moderate slope (Mostertshoekberg) in region of pylon 26.



Figure 5: Steep slopes and mountainous terrain with North Hex Sandstone Fynbos in region of pylon 39.



Figure 6: A section of the Dwarsrivier in the Michell's Pass region.



Figure 7: Zoomed in on rapids and pools along the Dwarsrivier in the Michell's Pass region.

3.2 Mammals

Several mammal species that historically occurred in this region, e.g. ungulates like Eland, Bontebok and Cape Mountain Zebra, have become locally extinct. Currently, the potential mammal species richness total along the proposed Romansrivier powerline route and immediate regions may be as much as 61 (see checklist: Appendix 1, Table 4), but more realistically only about 40 (or less) mammal species are likely to inhabit or occasionally utilise the site. Of these, the following are SCC:

- Leopard (*Panthera pardus*): The global (IUCN 2017) conservation status of this species is LC, but the regional SA assessment (Child et al. 2016) lists it as being VU. Although low numbers of Leopards do occur in the general region, they are generally solitary with wide home ranges. The proposed powerline route is likely to traverse some of the Leopard home range terrain, but utilisation of these areas is likely to be intermittent and infrequent. The disturbance impact of a powerline is considered to be insignificant to the general wellbeing of this large predator. Likewise, the disturbance impact during the construction phase would be short in duration and insignificant in overall extent.
- White-tailed Mouse (Mystromys albicaudatus): The unrevised conservation status of this species according to IUCN (2017) is EN, but the most recent assessment (Child *et al.* 2016) lists it as being VU. Although this species is known from the general region, it is unlikely (but not completely impossible) that it occurs along the proposed powerline route due to unfavourable habitat. The proposed powerline is thus of very little consideration for this species. Likewise, even if this species does actually occur here, the type of impacts associated with the construction and operational phases of a powerline along this route are generally of low significance to small rodents.
- **Spectacled Dormouse** (*Graphiurus ocularis*): Listed as being of LC by the IUCN (2017), but NT according to the regional SA assessment (Child *et al.* 2016). It is a rock-dwelling species that is likely to utilise some of the more mountainous terrain along the proposed route. The type of impacts associated with the construction and operational phases of a powerline along this route are generally of low significance to small rodents.
- African Clawless Otter (*Aonyx capensis*): Globally (IUCN 2017) listed as NT, but regionally (Child *et al.* 2016) considered to be of LC. This species is likely to utilise some of the main water courses along the proposed powerline route. The construction of new vehicle bridges may likely cause temporary disturbances for some otter individuals, but this impact is overall deemed to be low and likely to be neutral after the construction has been completed.
- Honey Badger (*Mellivora capensis*): Globally (IUCN 2017) of LC, but regionally (Child *et al.* 2016) regarded as NT. The projected impacts of the proposed powerline are of low significance for this species, both in terms of habitat transformation and disturbances during the construction and operational phases. This species is likely to occur in low numbers in this region.
- African Striped Weasel (*Poecilogale albinucha*): Similar to the Honey Badger, the conservation status of this species is globally (IUCN 2017) regarded to be of LC, but regionally (Child *et al.* 2016) it is considered to be NT. The projected impacts of the proposed powerline are of low significance for this species, both in terms of habitat transformation and disturbances during the construction and operational phases. This species is likely to occur in low numbers in this region.

• **Grey Rhebok** (*Pelea capreolus*): Globally (IUCN 2017; Child et al. 2016) listed as NT. Although this species occurs in mountainous and fynbos terrain in some of the larger protected areas in the general region, it is possible that they may occasionally utilise sections of the proposed powerline route. If so, then the disturbance during the construction phase may temporarily spook those individuals. However, the overall impacts in terms of disturbance and habitat transformation during the construction and operational phases are locally deemed insignificant for this species.

In summary, even though several mammal SCC occur in the general area, none are likely to be impacted in any significant way by the construction and maintenance of the proposed Romansrivier powerline.

The FIA rating for mammals (Table 1; score = 5.5) in the context of the Romansrivier powerline route is MODERATE at regional and LOW to MODERATE at national scales. From a mammal perspective there is thus no significant cause for concern in respect of the proposed powerline, but the overall impact can be reduced by implementing a variety of mitigation measures (details elsewhere in report).

Table 1: Mammal FIA of the Romansrivier powerline route at regional and national scales.						
Criterion	FIA score					
Known presence of threatened species	0					
Probable presence of threatened species	1					
Presence of Witzenberg Municipality endemics	0					
Presence of WC endemics	1					
Presence of SA endemics	1					
High species richness relative to the Witzenberg Municipality	0.5					
Important ecological functioning	0.25					
Size of the site	0.25					
Habitat quality of the site	0.5					
Extent of habitat heterogeneity	0.5					
Importance as an ecological corridor or an urban green zone	0.25					
Importance for genetic exchange	0.25					
TOTAL	5.5					

Table 1: Mammal FIA of the Romansrivier powerline route at regional and national scales

3.3 Amphibians

The potential amphibian species richness total along the proposed Romansrivier powerline route and immediate regions may be as much as 15 (see checklist: Appendix 1, Table 5), but more realistically only about eight amphibian species are likely to inhabit or occasionally utilise the site. Of these, the following are SCC:

• **Cape Rain Frog** (*Breviceps gibbosus*): The current global (IUCN 2017; Measey 2011) listing for this is NT. Although this frog has been recorded from 3319AC to the west of the proposed powerline route, it is unlikely to occur within this route due to a lack of suitable habitat.

• **Cape Caco** (*Cacosternum capense*): The current global (IUCN 2017; Measey 2011) listing for this is NT. Although this frog has been recorded from 3319AC to the west of the proposed powerline route, it is unlikely to occur within this route due to a lack of suitable habitat.

In summary, zero amphibian SCC are likely to occur within the area of the proposed Romansrivier powerline route.

The FIA rating for amphibians (Table 2; score = 4.5) in the context of the Romansrivier powerline route is MODERATE at regional and LOW to MODERATE at national scales. From an amphibian perspective there is thus no significant cause for concern in respect of the proposed powerline, but the overall impact can be reduced by implementing a variety of mitigation measures (details elsewhere in report).

Criterion	FIA score
Known presence of threatened species	0
Probable presence of threatened species	0
Presence of Witzenberg Municipality endemics	0
Presence of WC endemics	1
Presence of SA endemics	1
High species richness relative to the Witzenberg Municipality	0.5
Important ecological functioning	0.25
Size of the site	0.25
Habitat quality of the site	0.5
Extent of habitat heterogeneity	0.5
Importance as an ecological corridor or an urban green zone	0.25
Importance for genetic exchange	0.25
TOTAL	4.5

3.4 Reptiles

The potential reptile species richness total along the proposed Romansrivier powerline route and immediate regions may be as much as 54 (see checklist: Appendix 1, Table 6), but more realistically only about 45 reptile species are likely to inhabit or occasionally utilise the site. Of these, the following are SCC:

• **Geometric Tortoise** (*Psammobates geometricus*): The current global (IUCN 2017; Bates *et al.* 2014) listing for this is CR. The proposed Romansrivier powerline route passes through an area that may potentially be occupied by Geometric Tortoises (Figure 10), and these areas were therefore investigated during the field survey. Only the western-most section of the propose powerline route may potentially be inhabited by a few Geometric Tortoise individuals. However, the vegetation here are suboptimal Geometric Tortoise habitat, and it is doubtful that any specimens occur there.

• **Oelofsen's Girdled Lizard** (*Cordylus oelofseni*): The current global (IUCN 2017; Bates *et al.* 2014) listing for this is NT. Although this lizard has been recorded from 3319AC to the west of the proposed powerline route, it is not specifically known from proposed route. It is unlikely to occur here.

In summary, zero reptile SCC are likely to occur within the area of the proposed Romansrivier powerline route. However, as a precautionary approach, consideration is given in the event that Geometric Tortoises may be present in some of the remnant renosterveld patches.

The FIA rating for reptiles (Table 3; score = 4.5) in the context of the Romansrivier powerline route is MODERATE at regional and LOW to MODERATE at national scales. From a reptile perspective there is thus no significant cause for concern in respect of the proposed powerline, but the overall impact can be reduced by implementing a variety of mitigation measures (details elsewhere in report).

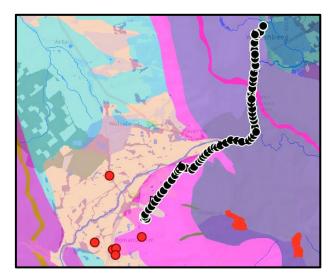
Criterion	FIA score
Known presence of threatened species	0
Probable presence of threatened species	0
Presence of Witzenberg Municipality endemics	0
Presence of WC endemics	1
Presence of SA endemics	1
High species richness relative to the Witzenberg Municipality	0.5
Important ecological functioning	0.25
Size of the site	0.25
Habitat quality of the site	0.5
Extent of habitat heterogeneity	0.5
Importance as an ecological corridor or an urban green zone	0.25
Importance for genetic exchange	0.25
TOTAL	4.5

Table 3: Reptile FIA of the Romansrivier powerline route at regional and national scales.

3.5 Geometric Tortoise considerations

Substantial anthropogenic land transformation has resulted in a Geometric Tortoise population size reduction of more than 90% over the past 100 years. Extensive habitat fragmentation contributes to the vulnerability of this species, with most of the remaining population occurring as scattered isolated subpopulations with little to no genetic flow. Today, even small remnant populations are of conservation importance. It is a habitat specialist, occurring within the following habitat parameters of the southwestern Cape (modified from Bates et al. 2014): *Fynbos Biome, predominantly in the Renosterveld Bioregion, which is comprised of a number of threatened vegetation types including Alluvium Fynbos, Sand Fynbos, Shale Fynbos, Shale Renosterveld, Granite Renosterveld and Silcrete Renosterveld. The general habitat comprises low-lying, undulating plains (seldom rocky terrain, but never koppies) with a dominant low to medium-high shrub layer, a strong restiod and ericoid presence and an essentially annual, herbaceous under- storey with perennial grasses.*

In the case of the proposed Romansrivier powerline project, the relevant two vegetation types are Breede Shale Fynbos and Breede Alluvium Fynbos (see Figure 9). Some of the Breede Shale Fynbos sections on the flatter western-most regions seem to be at least partially suited for Geometric Tortoises, but it is not optimal habitat for this species. The likelihood of tortoises inhabiting any of these sections are probably <30%, and probably in very low numbers if any occur at all. Further east along the proposed route, much of the Breede Shale Fynbos is on moderately sloped terrain which is generally not favoured by Geometric Tortoises. These areas most likely do not harbour any Geometric Tortoises. As for the Breede Alluvium Fynbos section, only a very small polyp of this vegetation type is traversed by the proposed powerline route. Currently, the vegetation of this small section seems rather overgrown and generally not suitable for Geometric Tortoises. In summary, only the western-most section of the propose powerline route may potentially be inhabited by a few Geometric Tortoise individuals, but more probably none are likely to be present there.



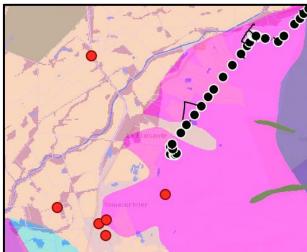


Figure 8: A map of vegetation types (SANBI 2012) and the proposed Romansrivier powerline route (string of black circles). Red circles denote the nearest known Geometric Tortoise records.

Figure 9: Zoomed in on Figure 8, the Geometric Tortoise records occur in Breede Shale Fynbos (bright pink polygon) and Breede Alluvium Fynbos (light pink polygon).

Prior to conducting the faunal site visit, a map (Figure 10) was prepared to highlight the areas where Geometric Tortoises may potentially occur. Confirmed records of Geometric Tortoises in the Romansrivier region towards Wolseley were plotted on this map, in relation to the proposed powerline route. Due to the close proximity of these records, there exists a reasonable chance that Geometric Tortoises may occur in patches within the southern reaches of the proposed powerline route. The section highlighted as a red polygon (structures 1-13) was predicted as being a high probability zone for the potential occurrence of Geometric Tortoises here, and the faunal site survey was focused in this area. The orange polygon (Figure 10; structures 14-24) was regarded as being a medium probability zone in this regard, and was also investigated during this site visit.



Figure 10: A section of the Romansrivier proposed powerline route indicated with black-centred white circles (= pylon positions). The section of the powerline within the red polygon is ranked as a high probability zone for the occurrence of Geometric Tortoises. The section of the powerline within the orange polygon is ranked as a medium probability zone for the occurrence of Geometric Tortoises. The blue circles denote sites with known Geometric Tortoise records.

3.6 Faunal impacts and general recommendations

The following types of impacts associated with the construction and maintenance of the proposed Romansrivier powerline have faunal considerations:

Reduction of faunal abundance due to habitat loss (including habitat transformation and fragmentation of natural habitat): For the proposed Romansrivier powerline project, the type of habitat loss is mostly in the form of access roads for the construction and maintenance of pylon structures. Some of the existing roads will need to be upgraded, and new roads will have to be constructed to reach specific pylon positions. Vegetation clearing at pylon footprints and laydown areas will also contribute to habitat loss. The extent of habitat loss/transformation projected for the proposed Romansrivier powerline route is nearly 50 000 m² (~5 ha). More than half (~3.6 ha) of this clearing will be for access roads. Only 800 m² will take place in endangered (400 m²) or vulnerable (400 m²) vegetation types. In response to the loss of natural vegetated patches, it is typical that the abundance of certain faunal species will be reduced accordingly. Habitat transformation has already occurred in several areas, mostly as a result of historic and current agricultural activities. The proposed Romansrivier powerline project is not likely to add significantly to this type of impact, other than perhaps some temporary habitat transformation of the pylon laydown areas. The fragmentation of natural habitat at a landscape level has shown to be a substantial negative impact for certain species like Geometric Tortoises, but less so for birds and most generalist faunal species. However, the scale

of habitat fragmentation associated with the proposed Romansrivier powerline, i.e. road construction and upgrades, does not constitute a significant impact in this regard. For SCC like the Geometric Tortoise, it is the historic loss, transformation and fragmentation of natural habitat that has caused its current dire conservation status listing of being Critically Endangered. It is presumed with moderate certainty that this species does not occur within the project study site. In summary, due to the general lack of SCC, the reduction of faunal abundance as a result of natural habitat loss, transformation and fragmentation associated with this particular project is deemed to be of *Low* significance without and with mitigation.

- Reduction of faunal abundance due to disturbances: The presence of people, vehicles and machinery is likely to cause temporary disturbances to certain faunal species, especially for medium to large sized mammals. Likewise, blasting activities will cause certain species to temporarily leave the general area. Due to the general lack of SCC and the temporary nature of the disturbance, this impact is deemed to be *Insignificant*.
- Faunal mortalities by vehicular traffic: During the construction and maintenance of pylon structures, faunal mortalities may occur on the roads. Due to the general lack of SCC and the very low volumes of slow-moving traffic, this impact is deemed to be *Insignificant*.

The following mitigation measures are proposed to reduce some of the negative impacts described above. Most of these mitigation measures are also applicable to other components of the terrestrial ecology impact assessment. Additionally, the mitigations for freshwater ecology impacts (not listed here) are also relevant to some of the faunal communities:

- Apply site-specific mitigation specified in the EMP.
- Apply a strict no-fire on site policy, with a protocol in place to control/extinguish veld fires should any accidently break out during the construction phase.
- Apply a strict no-poaching on site policy.
- Appoint an ECO to monitor construction activities and compliance with the EMP.
- Locate site camps in transformed areas.
- Limit the footprint area of the construction activity to what is absolutely essential.
- Define all areas outside of the planned project and construction footprint as no-go areas.
- Demarcate no-go areas.
- Restrict access to no-go areas by construction personal.
- Avoid the piling of excavated rock on natural vegetation.
- Restrict the movement of construction vehicles to new and existing access roads only.

A search and rescue initiative for faunal SCC prior to the construction phase is not a deemed necessary. However, in the unlikely event that Geometric Tortoise specimens (live or dead) are coincidently encountered on site during the construction phase, the ECO should report this (with photographic evidence) to the herpetologists at CapeNature. The precise locality information (preferably coordinates) must be noted, and such specimens must be released in the immediate vicinity of where they were found. If found in a high-risk area, such specimens can be moved to the nearest safe area of natural habitat, preferably not more than 50 m away.

4 **REFERENCES**

The following references were consulted in preparing this faunal baseline assessment:

BAARD, E.H.W. 1995. A preliminary analysis of the habitat of the geometric tortoise, *Psammobates* geometricus. South African Journal of Wildlife Research 25(1): 8–13.

BAARD, E.H.W. and HOFMEYR, M.D. 2014. *Psammobates geometricus* (Linnaeus, 1758). Pp. 80-81. In: Bates M.F., Branch W.R., Bauer A.M., Burger M., Marais J., Alexander G.J. and De Villiers M.S. (eds). *Atlas and Red List of the Reptiles of South Africa, Lesotho and Swaziland*. Suricata 1. South African National Biodiversity Institute, Pretoria.

BATES, M.F., BRANCH, W.R., BAUER, A.M., BURGER, M., MARAIS, J., ALEXANDER, G.J. and DE VILLIERS, M.S. (eds). 2014. *Atlas and Red List of the Reptiles of South Africa, Lesotho and Swaziland*. Suricata 1. South African National Biodiversity Institute, Pretoria.

CHILD, M.F., ROXBURGH, L., DO LINH SAN, E., RAIMONDO, D. and DAVIES-MOSTERT, H.T. 2016. The Red List of Mammals of South Africa, Swaziland and Lesotho. South African National Biodiversity Institute and Endangered Wildlife Trust, South Africa.

CUNNINGHAM, J., BAARD, E.H.W., HARLEY, E.H. & O'RYAN, C. 2002. Investigation of genetic diversity in fragmented geometric tortoise (*Psammobates geometricus*) populations. *Conservation Genetics* 3: 215–223.

EMMS, P. 2017. Botanical Assessment: Proposed Eskom Powerline from Romansrivier Substation to Ceres Substation, Witzenberg Municipality, Western Cape. *EIA report compiled for SRK Consulting*.

GOODE, E.V., FOLEY, K.E. & BAARD, E.H.W. 2012. The Geometric Tortoise: Quietly 'Slipping' into Extinction. *The Tortoise* 1(1): 40-49.

HENEN, B.T., HOFMEYR, M.D., BALSAMO, R.A. & WEITZ, F.M. 2005. Lessons from the food choices of the endangered geometric tortoise *Psammobates geometricus*. *South African Journal of Science* 101: 435–438.

HOFMEYR, M.D., HENEN, B.T. & BAARD, E.H.W. 2006. Conservation action plan for the Endangered geometric tortoise. *Chelonii* 4: 101–105.

MEASEY, G.J. (ed.) 2011. *Ensuring a future for South Africa's frogs: a strategy for conservation research*. SANBI Biodiversity Series 19. South African National Biodiversity Institute, Pretoria.

MINTER, L.R., BURGER, M., HARRISON, J.A., BRAACK, H.H., BISHOP, P.J. and KLOEPFER, D., (eds.) 2004. *Atlas and Red Data Book of the Frogs of South Africa, Lesotho and Swaziland*. SI/MAB Series #9. Smithsonian Institution, Washington, DC, 360 pp.

5 APPENDIX 1: Species checklists

Table 4: A checklist of mammals that are known from or may potentially occur along the proposed Romansrivier powerline route. Conservation status according to IUCN and local (SA) listings include the following categories: Least Concern (LC), Near Threatened (NT), Vulnerable (VU) and Endangered (EN). Endemism is as follow: Endemic to South Africa, Lesotho and Swaziland (SA), endemic to Western Cape (WC). Scoring for likelihood of occurrence: possible occurrence (1), probable occurrence (2) and confirmed occurrence (3).

Scientific name	English name	IUCN/SA	Endemism	Occur	Notes
Bathyergidae	African mole-rats	-	-		
Bathyergus suillus	Cape Dune Mole-rat	LC/LC	WC	1	
Cryptomys hottentotus	Common Mole-rat	LC/LC	0	2	
Georychus capensis	Cape Mole-rat	LC/LC	SA	1	
Gliridae	Dormice				
Graphiurus ocularis	Spectacled Dormouse	LC/ NT	SA	2	
Muridae	Old World rats and mice & gerbils				
Acomys subspinosus	Cape Spiny Mouse	LC/LC	SA	2	
Dendromus melanotus	Grey Climbing Mouse	LC/LC	0	2	
Dendromus mesomelas	Brant's Climbing Mouse	LC/LC	0	1	
Desmodillus auricularis	Short-tailed Gerbil	LC/LC	0	1	
Gerbilliscus afra	Cape Gerbil	LC/LC	near WC	2	
Gerbilliscus paeba	Hairy-footed Gerbil	NE/LC	0	1	
Micaelamys namaquensis	Namaqua Rock Mouse	LC/LC	0	2	
Mus minutoides	Pygmy Mouse	LC/LC	0	2	
Myomyscus verreauxii	Verreaux's Mouse	LC/LC	SA	1	
Mystromys albicaudatus	White-tailed Mouse	EN/VU	SA	1	
Otomys irroratus	Southern African Vlei Rat	LC/LC	SA	2	
Rhabdomys pumilio	Xeric Four-striped Mouse	LC/LC	SA	3	Recorded during site visit (Burger 2017)

Scientific name	English name	IUCN/SA	Endemism	Occur	Notes
Nesomyidae	Nesomyid rodents				
Dendromus melanotis	Grey African Climbing Mouse	LC/LC	0	1	
Hystricidae	Old World porcupines				
Hystrix africaeaustralis	Cape Porcupine	LC/LC	0	3	Recorded during site visit (Burger 2017)
Leporidae	Hares & rabbits				
Lepus capensis	Cape Hare	LC/LC	0	2	
Lepus saxatilis	Scrub Hare	LC/LC	0	1	
Pronolagus saundersiae	Hewitt's Red Rock Hare	LC/LC	SA	2	
Orycteropodidae	Aardvark				
Orycteropus afer	Aardvark	LC/LC	0	1	
Procaviidae	Hyraxes				
Procavia capensis	Rock Hyrax	LC/LC	0	2	
Chrysochloridae	Golden moles				
Chrysochloris asiatica	Cape Golden Mole	LC/LC	SA	2	
Macroscelidae	Sengis				
Elephantulus edwardii	Cape Rock Sengi	LC/LC	SA	2	
Macroscelides proboscideus	Karoo Round-eared Sengi	LC/LC	0	2	
Soricidae	Shrews				
Crocidura cyanea	Reddish-Grey Musk Shrew	LC/LC	0	2	
Myosorex varius	Forest Shrew	LC/LC	SA	2	
Suncus varilla	Lesser Dwarf Shrew	LC/LC	0	2	
Rhinolophidae	Old World horseshoe & leaf-nosed bats				
Rhinolophus capensis	Cape Horseshoe Bat	LC/LC	near SA	2	
Rhinolophus clivosus	Geoffroy's Horseshoe Bat	LC/LC	0	1	

Table 4 (continued)					
Scientific name	English name	IUCN/SA	Endemism	Occur	Notes
Nycteridae	Slit-faced bats				
Nycteris thebaica	Egyptian Slit-faced Bat	LC/LC	0	2	
Molossidae	Free-tailed bats				
Tadarida aegyptiaca	Egyptian Free-Tailed Bat	LC/LC	0	2	
Molossidae	Free-tailed bats				
Tadarida aegyptiaca	Egyptian Free-Tailed Bat	LC/LC	0	2	
Miniopteridae	Long-fingered bats				
Miniopterus natalensis	Natal Long-Fingered Bat	LC/LC	0	1	
Vespertilionidae	Plain-faced bats				
Eptesicus hottentotus	Long-Tailed Serotine Bat	LC/LC	0	2	
Myotis tricolor	Temmink's Hairy Bat	LC/LC	0	1	
Neoromicia capensis	Cape Serotine Bat	LC/LC	0	2	
Canidae	Jackals, foxes and relatives				
Canis mesomelas	Black-backed Jackal	LC/LC	0	1	
Otocyon megalotis	Bat-eared Fox	LC/LC	0	2	
Vulpes chama	Cape Fox	LC/LC	0	2	
Felidae	Cats				
Caracal caracal	Caracal	LC/LC	0	2	
Felis silvestris	African Wild Cat	LC/LC	0	2	
Panthera pardus	Leopard	LC/ VU	0	1	
Hyaenidae	Hyenas				
Proteles cristata	Aardwolf	LC/LC	0	1	

able 4 (continued)						
Scientific name	English name	IUCN/SA	Endemism	Occur	Notes	
Herpestidae	Mongooses					
Cynictis penicillata	Yellow Mongoose	LC/LC	0	2		
Herpestes ichneumon	Large Grey Mongoose	LC/LC	0	1		
Herpestes pulverulentus	Cape Grey Mongoose	LC/LC	0	3	Recorded during site visit (Burger 2017)	
Atilax paludinosus	Water Mongoose	LC/LC	0	2		
Mustelidae	Weasels, badgers, otters & relatives					
Aonyx capensis	African Clawless Otter	NT/LC	0	2		
lctonyx striatus	Striped Polecat	LC/LC	0	1		
Mellivora capensis	Honey Badger	LC/NT	0	2		
Poecilogale albinucha	African Striped Weasel	LC/NT	0	2		
Viverridae	Genets & civets					
Genetta genetta	Small-spotted Genet	LC/LC	0	2		
Genetta tigrina	Cape Genet	LC/LC	SA	2		
Cercopithecidae	Old World Monkeys					
Papio ursinus	Chacma Baboon	LC/LC	0	2		
Bovidae	Antelope and relatives					
Oreotragus oreotragus	Klipspringer	LC/LC	0	1		
Pelea capreolus	Grey Rhebok	LC/ NT	SA	1		
Raphicerus campestris	Steenbok	LC/LC	0	2		
Raphicerus melanotis	Cape Grysbok	LC/LC	SA	1		
Sylvicapra grimmia	Common Duiker	LC/LC	0	2		

Table 5: A checklist of amphibians that are known from or may potentially occur along the proposed Romansrivier powerline route. Conservation status according to IUCN and local (SA) listings include the following categories: Least Concern (LC) and Near Threatened (NT). Endemism is as follow: Endemic to South Africa, Lesotho and Swaziland (SA), endemic to Western Cape (WC). Scoring for likelihood of occurrence: known from the general region, but not likely to occur within the study area (0), possible occurrence (1) and probable occurrence (2). The respective SAFAP (Minter *et al.* 2004) records for each species and QDS are indicated.

Scientific name	English name	IUCN/SA	Endemism	Occur	Notes
Brevicipitidae	Rain frogs and relatives	-	-	-	
Breviceps gibbosus	Cape Rain Frog	NT/NT	WC	0	3319AC
Breviceps montanus	Mountain Rain Frog	LC/LC	WC	2	3319AC, AD
Bufonidae	Toads				
Capensibufo tradouwi	Tradouw Mountain Toadlet	LC/LC	WC	0	No SAFAP records, but known from this region
Sclerophrys capensis	Raucous Toad	LC/LC	SA	2	3319AC, AD
Vandijkophrynus angucticeps	Cape Sand Toad	LC/LC	SA	1	3319AC
Vandijkophrynus gariepensis	Karoo Toad	LC/LC	SA	2	3319AD
Heleophrynidae	Ghost frogs				
Heleophryne purcelli	Cape Ghost Frog	LC/LC	WC	1	3319AD
Pyxicephalidae	Pyxicephalid frogs				
Amietia fuscigula	Cape River Frog	LC/LC	SA	2	3319AC, AD
Arthroleptella bicolor	Bainskloof Moss Frog	LC/LC	WC	0	3319AC; recorded from Waterfall Nature Reserve
Cacosternum boettgeri	Boettger's Caco	LC/LC	0	2	3319AC
Cacosternum capense	Cape Caco	NT/NT	WC	0	3319AC
Strongylopus bonaespei	Banded Stream Frog	LC/LC	WC	1	3319AC, AD
Strongylopus grayii	Clicking Stream Frog	LC/LC	0	2	3319AC, AD
Tomopterna delalandii	Cape Sand Frog	LC/LC	SA	2	3319AC, AD
Pipidae	Pipid frogs				
Xenopus laevis	Common Platanna	LC/LC	0	2	No SAFAP records, but known from this region

Table 6: A checklist of reptiles that are known from or may potentially occur along the proposed Romansrivier powerline route. Conservation status according to IUCN and local (SA) listings include the following categories: Not Evaluated (NE), Least Concern (LC), Near Threatened (NT) and Critically Endangered (CR). Endemism is as follow: Endemic to South Africa, Lesotho and Swaziland (SA), endemic to Western Cape (WC). Scoring for likelihood of occurrence: known from the general region, but not likely to occur within the study area (0), possible occurrence (1), probable occurrence (2) and confirmed occurrence (3). The respective SARCA (Bates *et al.* 2014) records for each species and QDS are indicated.

Scientific name	English name	IUCN/SA	Endemism	Occur	Notes
Pelomedusidae	Side-necked terrapins		-	-	
Pelomedusa galeata	South African Helmeted Terrapin	NE/LC	SA	2	No SARCA records, but known from this region
Testudinidae	Tortoises				
Chersina angulata	Angulate Tortoise	LC/LC	near SA	2	3319AC
Homopus areolatus	Parrot-beaked Tortoise	LC/LC	SA	2	3319AC
Psammobates geometricus	Geometric Tortoise	CR/CR	WC	1	3319AC, AD
Gekkonidae	Geckos				
Afrogecko porphyreus	Marbled Leaf-toed Gecko	LC/LC	SA	2	3319AC, AD
Chondrodactylus bibronii	Bibron's Gecko	NE/LC	0	2	3319AD
Goggia hexapora	Cederberg Pygmy Gecko	LC/LC	WC	2	3319AC, AD
Goggia microlepidota	Small-scaled Gecko	LC/LC	WC	0	3319AD
Pachydactylus formosus	Southern Rough Gecko	LC/LC	WC	2	3319AC, AD
Pachydactylus geitje	Ocellated Gecko	LC/LC	SA	2	3319AC, AD
Lacertidae	Lacertid lizards				
Australolacerta australis	Southern Rock Lizard	LC/LC	WC	1	3319AD
Nucras tessellata	Western Sandveld Lizard	NE/LC	0	1	No SARCA records, but known from this region
Pedioplanis burchelli	Burchell's Sand Lizard	LC/LC	SA	2	3319AC, AD
Pedioplanis I. pulchella	Common Sand Lizard	NE/LC	Near SA	2	3319AC
Tropidosaura gularis	Cape Mountain Lizard	LC/LC	SA	1	No SARCA records, but known from this region
Tropidosaura m. montana	Common Mountain Lizard	LC/LC	WC	2	3319AC

Table 6 (continued)					
Scientific name	English name	IUCN/SA	Endemism	Occur	Notes
Cordylidae	Cordylid lizards				
Chamaesaura anguina	Cape Grass Lizard	NE/LC	0	2	3319AD
Cordylus cordylus	Cape Girdled Lizard	LC/LC	1	2	3319AC, AD
Cordylus oelofseni	Oelofsen's Girdled Lizard	NT/NT	WC	0	3319AC
Hemicordylus capensis	Cape Cliff Lizard	LC/LC	Near WC	1	No SARCA records, but known from this region
Karusasaurus polyzonus	Southern Karusa Lizard	LC/LC	0	2	3319AC, AD
Pseudocordylus microlepidotus	Cape Crag Lizard	LC/LC	0	2	3319AC, AD
Gerrhosauridae	Plated lizards				
Tetradactylus seps	Short-legged Seps	LC/LC	SA	2	No SARCA records, but known from this region
Tetradactylus tetradactylus	Cape Long-tailed Seps	LC/LC	SA	2	3319AC, AD
Scincidae	Skinks				
Acontias meleagris	Cape Legless Skink	LC/LC	SA	2	No SARCA records, but known from this region
Trachylepis capensis	Cape Skink	LC/LC	0	2	3319AC, AD
Trachylepis homalocephala	Red-Sided Skink	NE/LC	SA	2	3319AC, AD
Trachylepis variegata	Variegated Skink	NE/LC	0	2	3319AC
Agamidae	Agamid lizards				
Agama atra	Southern Rock Agama	LC/LC	0	2	3319AC, AD
Agama hispida	Spiny Ground Agama	LC/LC	0	2	3319AC
Chamaeleonidae	Chameleons				
Bradypodion gutturale	Little Karoo Dwarf Chameleon	LC/LC	WC	2	3319AC, AD

Scientific name	English name	IUCN/SA	Endemism	Occur	Notes
	_	IUCIN/SA	Endemism	Occur	Notes
Typhlopidae	Blind snakes				
Rhinotyphlops lalandei	Delalande's Beaked Blind Snake	NE/LC	0	2	3319AC
Leptotyphlopidae	Thread snakes				
Leptotyphlops nigricans	Black Thread Snake	LC/LC	SA	2	3319AC
Lamprophiidae	Lamprophid snakes				
Amplorhinus multimaculatus	Cape Many-spotted Snake	LC/LC	0	2	3319AC
Boaedon capensis	Brown House Snake	NE/LC	0	2	No SARCA records, but known from this region
Duberria lutrix	Common Slug Eater	LC/LC	SA	2	3319AC, AD
Homoroselaps lacteus	Spotted Harlequin Snake	LC/LC	SA	2	3319AC
Lamprophis guttatus	Spotted Rock Snake	LC/LC	Near SA	2	3319AD
Lycodonomorphus inornatus	Olive Ground Snake	LC/LC	SA	2	No SARCA records, but known from this region
Lycodonomorphus rufulus	Brown Water Snake	NE/LC	0	2	No SARCA records, but known from this region
Prosymna sundevallii	Sundevall's Shovel-snout	LC/LC	0	2	3319AC, AD
Psammophis crucifer	Montane Grass Snake	LC/LC	0	2	3319AC, AD
Psammophis notostictus	Karoo Whip Snake	NE/LC	0	2	3319AC, AD
Psammophylax rhombeatus	Spotted Skaapsteker	NE/LC	0	2	3319AC, AD
Pseudaspis cana	Mole Snake	NE/LC	0	2	3319AC, AD
Colubridae	Colubrid snakes				
Crotaphopeltis hotamboeia	Herald Snake	NE/LC	0	2	No SARCA records, but known from this region
Dasypeltis scabra	Rhombic Egg Eater	LC/LC	0	2	3319AD
Dispholidus typus	Boomslang	NE/LC	0	2	No SARCA records, but known from this region

Table 6 (continued)					
Scientific name	English name	IUCN/SA	Endemism	Occur	Notes
Elapidae	Cobras, mambas & relatives				
Aspidelaps I. lubricus	Coral Shield Cobra	NE/LC	0	2	3319AC
Naja nigricincta woodi	Black Spitting Cobra	NE/LC	0	1	3319AC
Naja nivea	Cape Cobra	NE/LC	0	2	3319AC, AD
Viperidae	Adders & vipers				
Bitis arietans	Puff Adder	NE/LC	0	2	3319AC
Bitis rubida	Red Adder	LC/LC	Near WC	1	No SARCA records, but known from this region
Bitis atropos	Berg Adder	LC/LC	0	2	3319AC